

LEGEND

- **1** NORTHWEST ENTRANCE PLAZA & APPROACH • INFORMATION KIOSK
 - PERMIT PICK-UP
 - CAMPSITE BOOKING
 - DINNING
- PARKING FACILITIES WASHROOM FACILITIES
- RENTALS
- 2 FOOD TRUCK STAGING
- OUTDOOR CLASSROOM 3
 - AMPHITHEATRE SEATING
 - EDUCATIONAL BASED PROGRAM
 - ECO-TOURISM PROGRAM
- 4 PROMENADE
 - ACCESSIBLE TRAILS
 - RECREATIONAL OPEN SPACE

- **5** GROUP COOKING/PICNIC AREA
- 12 DAY USE PICNIC AREAS
- FIREPITS
- GRILLS
- FAMILY SEATING
- ACCESSUBLE FEATURES
- DAY USE RENTAL
- 6 ADA WATER ACCESS PLATFORM
- LEARN TO SWIM PROGRAMS
- WATER SAFETY PROGRAMS
- 7 SMALL NATURE PLAY AREA
- 8 **GROUP DAY USE AREA**
 - THIRD PARTY SPACE RENTAL
 - SPECIAL EVENTS REUNIONS, BIRTHDAYS ETC.



- **10** SOUTH ENTRANCE PLAZA
- **11** SPECIAL EVENT TENT AREA
 - STAGING FOR POP UP PROGRAM AND SPECIAL EVENTS

1:800

- POWER HOOKUPS FOR VENDORS
- DEMO DAYS
- FESTIVAL EVENT SPACE
- 12 BUS DROP-OFF







CONCEPT FRAMEWORK DIAGRAM

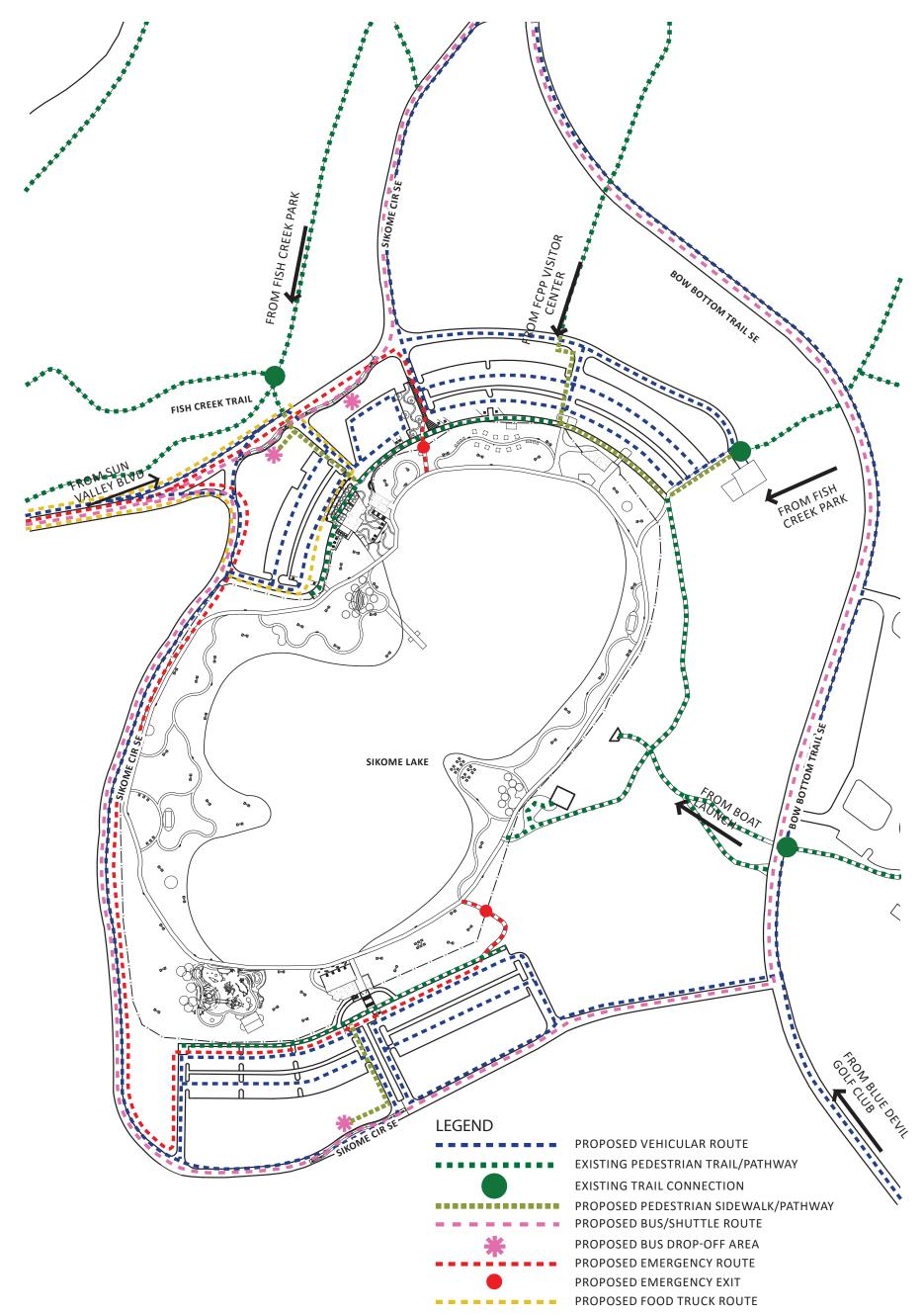








CIRCULATION DIAGRAM

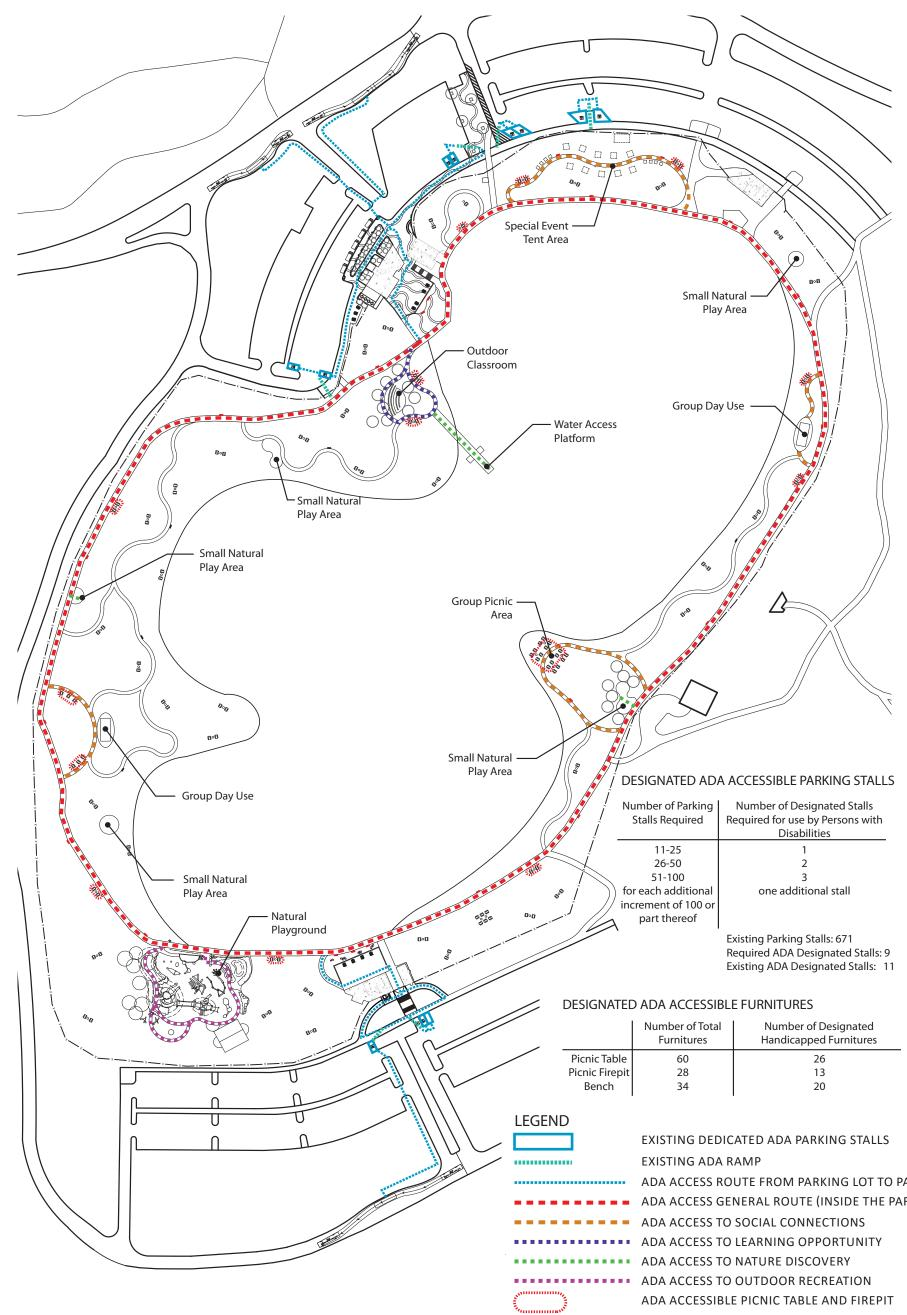








ADA ACCESSIBILITY DIAGRAM



	Number of Total Furnitures	Number of Designated Handicapped Furnitures
nic Table	60	26
nic Firepit	28	13
Bench	34	20
		1

EXISTING DEDICATED ADA PARKING STALLS
EXISTING ADA RAMP
ADA ACCESS ROUTE FROM PARKING LOT TO PARK
ADA ACCESS GENERAL ROUTE (INSIDE THE PARK)
ADA ACCESS TO SOCIAL CONNECTIONS
ADA ACCESS TO LEARNING OPPORTUNITY
ADA ACCESS TO NATURE DISCOVERY
ADA ACCESS TO OUTDOOR RECREATION
ADA ACCESSIBLE PICNIC TABLE AND FIREPIT
ADA ACCESSIBLE BENCH

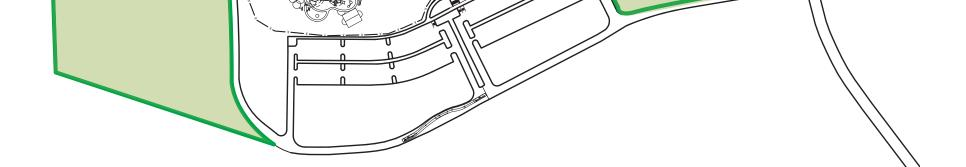






ð

ZONING AMENDMENT DIAGRAM



LEGEND

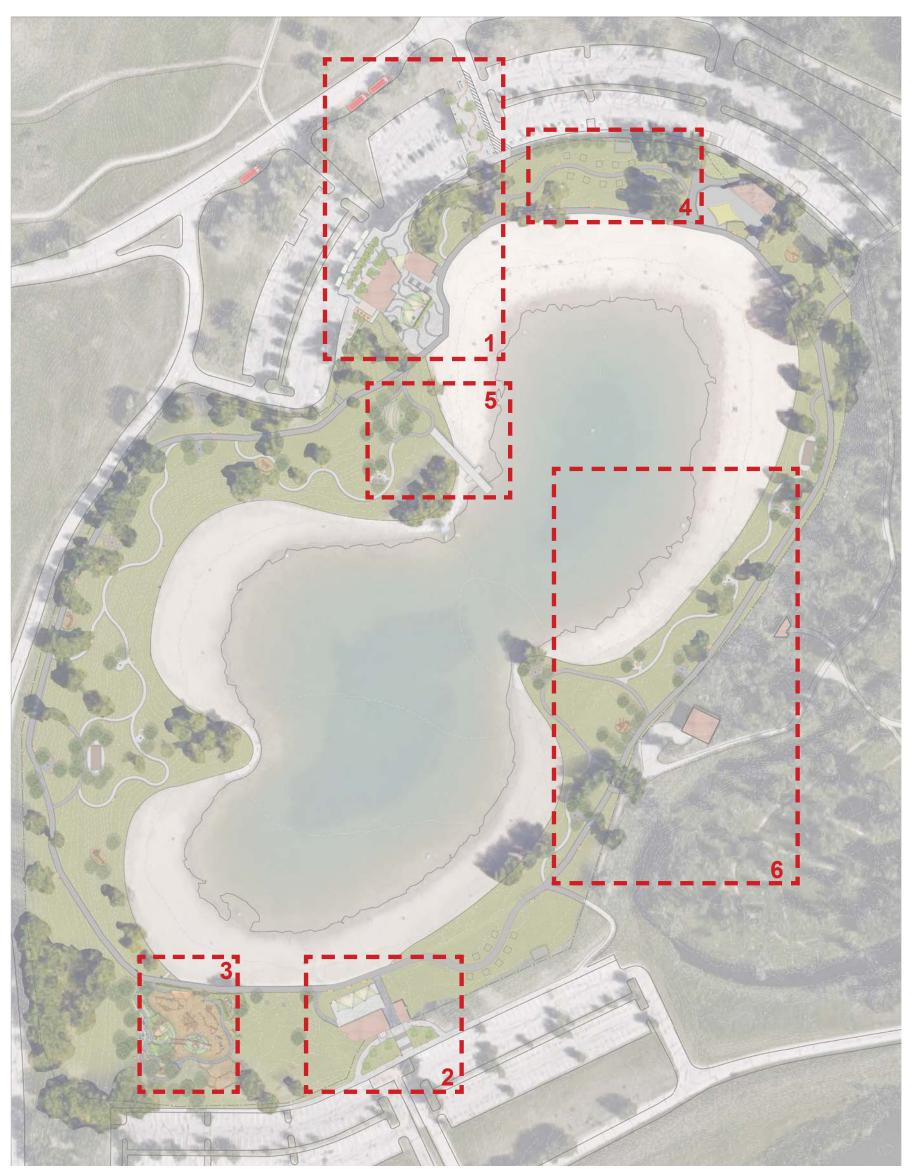
NATURAL AREA ZONE







ENLARGEMENT PLAN KEY MAP



LEGEND

- **1** NORTHWEST ENTRY PLAZA AND APPROACH
- 2 SOUTH ENTRY PLAZA
- **3** KID NATURAL PLAYGROUND
- 4 TENT SPECIAL EVENT AREA
- 5 OUTDOOR CLASSROOM AND WATER ACCESS PLATFROM
- 6 GROUP COOKING/PICNIC AREAS







1. NORTHWEST PLAZA AND APPROACH

* PICTURES ARE EXAMPLES AND FOR REFERENCE ONLY.





LEGEND

- **1** WAVING WOODEN BENCH
- **2** BIKE RACK
- 3 LIGHT BOLLARD
- **4** TRASH RECEPTACLE
- **5** EXPOSED AGGREGATE PAVING
- 6 CANOPY
- 7 BENCH
- 8 KIOSK
- **9** CONCRETE
- **10** CAFE/CONCESSION
- **11** FOOD TRUCK
- 12 BUS DROP-OFF





6





2. SOUTH ENTRANCE PLAZA

* PICTURES ARE EXAMPLES AND FOR REFERENCE ONLY.





LEGEND

- **1** TRASH RECEPTACLE
- **2** GRAVEL PATHWAY
- **3** BENCH
- 4 PICNIC TABLE AND FIREPIT
- **5** CANOPY
- **6** CONCRETE







3. LARGE NATURE PLAY AREA

* PICTURES ARE EXAMPLES AND FOR REFERENCE ONLY.



































LEGEND

- **1** GATEWAY
- 2 LOW WOODEN FENCE
- **3** WOODEN DECK PARENTS SITTING AREA
- 4 BOULDER, DECK, LOG AND MESH PLAY FEATURE
- **5** NATURAL BOULDER CLIMBING WALL
- 6 LOG STEPS
- 7 NATURAL STONE LANDSCAPE FEATURE
- 8 HILL SLIDE
- 9 DEADWOOD ARCH
- **10** WOODEN DECKS WITH LOGS

- **11** BIRD NEST FOR KIDS PLAY
- **12** MESH TUNNEL/BRIDGE
- 13 SWIRLING SLIDE
- **14** BOULDER, LOG AND MESH PLAY FEATURE
- 15 LOG JAM
- **16** LOG JAM WITH FALLER TREE
- **17** WOODEN STAKES PLAY FEATURE
- 18 SAND PIT

19 NATURAL WOODEN SWING

- **20** TODDLER LOW SLIDE
- 21 FIBER MULCH
- **22** GRAVEL PATHWAY

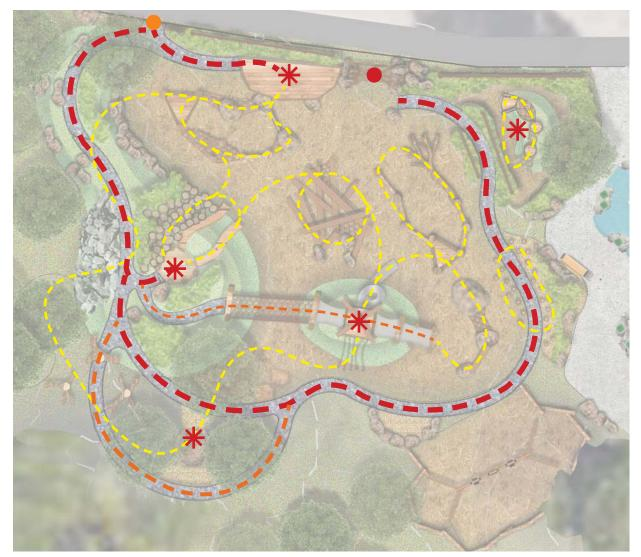


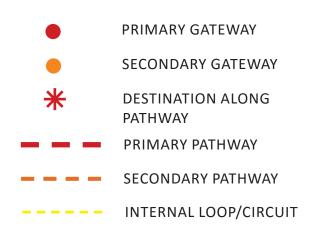




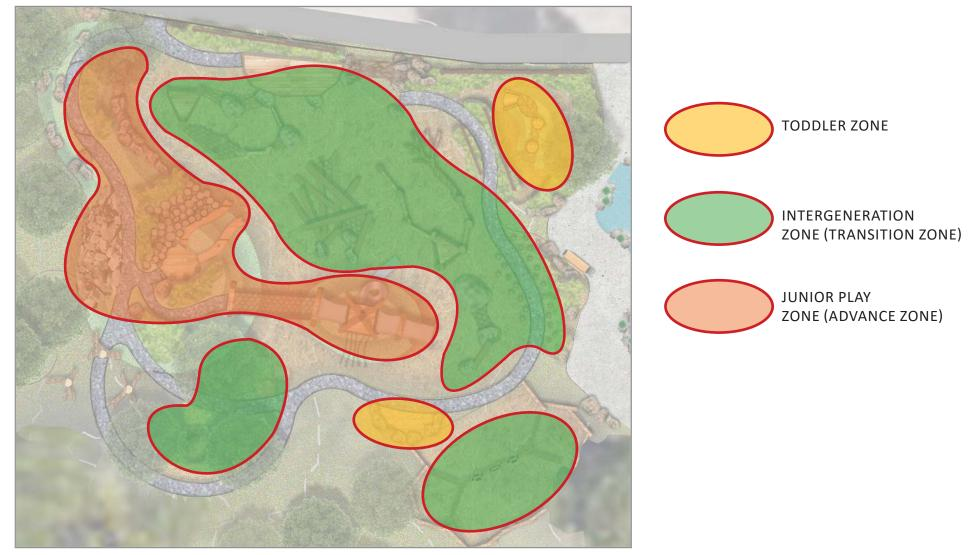
LARGE NATURE PLAY AREA DIAGRAMS

FUNCTIONAL LOOP DIAGRAM





AGE ZONE DIAGRAM



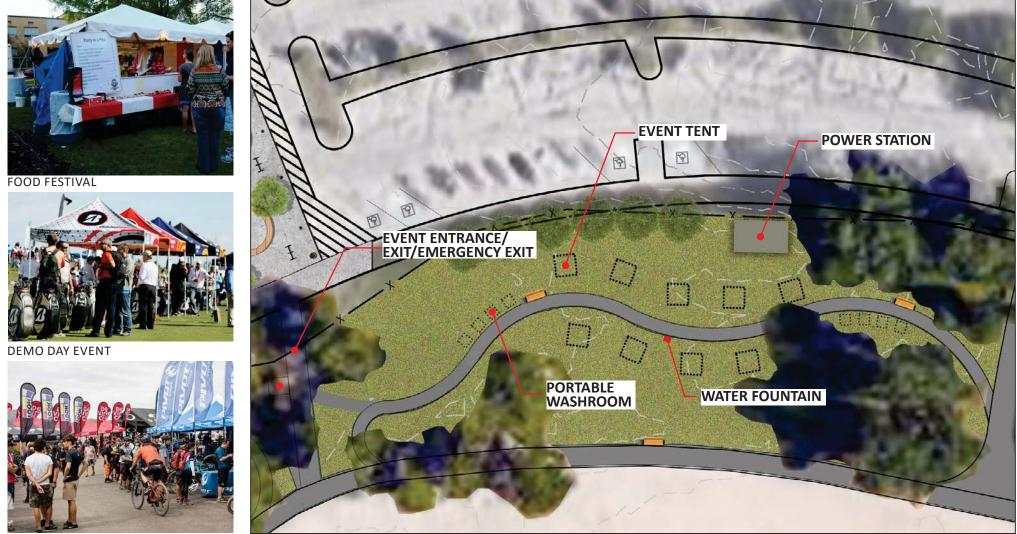






4. SPECIAL EVENT TENT AERA

* PICTURES ARE EXAMPLES AND FOR REFERENCE ONLY.



DEMO DAY EVENT

5. OUTDOOR CLASSROOM AND WATER ACCESS PLATFORM

* PICTURES ARE EXAMPLES AND FOR REFERENCE ONLY.



WHEELCHAIR ACCESSIBLE WATER PLATFORM







6. GROUP COOKING/PICNIC AREAS

* PICTURES ARE EXAMPLES AND FOR REFERENCE ONLY.













