# THE BUTTERFLIES AND MOTHS (LEPIDOPTERA)

# OF THE CANADIAN SHIELD NATURAL REGION OF ALBERTA:

Preliminary Survey of the Richardson Dunes, Maybelle River, and Marguerite Crag & Tail Wildland Parks

Prepared by:

**Chris Schmidt** 

#208-10422 78 Ave. Edmonton, AB T6G 1P2

e-mail: neoarctia@hotmail.com

**Greg Pohl** 

**Northern Forestry Centre, Canadian Forest Service** 

5320-122 St., Edmonton, AB T6H 3S5

e-mail: GPohl@NRCan.gc.ca

**Prepared for:** 

**Alberta Environment** 

December 2000

The Butterflies and Moths (Lepidoptera) of the Canadian Shield Natural Region of Alberta: Preliminary Survey of the Richardson Dunes, Maybelle River, and Marguerite Crag & Tail Wildland Parks

#### Introduction

The Canadian Shield ecoregion is one of six natural regions found in Alberta. It is restricted to the extreme northeastern part of the province (Strong & Leggat 1992). This region is further divided into the Kazan Upland and Athabasca Plain that are located north and south of Lake Athabasca, respectively. Although the Lepidoptera are one of the dominant insect groups of the Boreal Plain (Danks 1979), very few accounts of local butterfly inventories are available (Bird et al. 1995), and no published inventories of moths exist for any given site in Alberta. The recently established parks within the Athabasca Plain subregion, consisting of the Richardson River Dunes Wildland Park, Marguerite Crag & Tail Wildland Park, Maybelle River Wildland Park and Athabasca Dunes Ecological Reserve, encompass a unique sand dune complex. Typical boreal habitats are also represented. The purpose of this report is to provide a summary of the Lepidoptera species found to date within the new parks and adjacent areas, with a brief synopsis of species' distribution patterns and conservation status.

#### **Methods & Materials**

The core study area consisted of the Richardson Dunes Wildland Park, Maybelle River Wildland Park, and adjacent areas which were accessible by quad ATV's. Some sampling was also conducted in Marguerite Crag & Tail Wildland Park, but was limited due to helicopter-only access. Unique habitat elements consist of extensive stabilized and active sand dunes, and exposed bedrock outcrops (Strong & Leggat 1992). Field work was conducted from June 11 - 15, 2000 and August 21 - 26, 2000 by members of the Alberta Lepidoptersists' Guild: Andrew Mitchell, Greg Pohl, Chris Schmidt (June) and Dave Lawrie, Doug Macaulay (August).

Sampling was conducted by active netting during the day for diurnal species. Light trapping was conducted using a combination of 12 watt DC ultraviolet light traps (BioQuip Products, Gardena, CA. 12V, 7 Amp-hour Rocket rechargeable battery, Global & Yuasa Battery Co., Korea) and 175 watt mercury vapour sheet traps at night (powered by 350-watt Honda generator). Sites were chosen to maximize habitat diversity. The habitats sampled consisted of open jack pine forest and stabilized dunes (JP1), mature closed canopy jack pine forest with a shrub understory (JP2), active sand dunes (SD), riparian shrub / woodland (RP), open black spruce / peatlands (PL), open mixed wood uplands (UL), and willow/ sedge fens (WF). Sampling localities representative of each habitat are given in Table 1.

Specimens were identified using pertinent literature sources and the private collections of members of the Alberta Lepidopterists' Guild. Some species determinations were confirmed by Gary Anweiler (Edmonton), J. Donald Lafontaine (Ottawa) and Jim Troubridge (Langley, B.C.) Nomenclature follows that of Lafontaine et al. (2000), and common names, where available, follow Bird et al. (1995), Covell (1981) and Jones (1951).

**Table 1:** Habitat and location of collection sites.

Habitat	Location	Co-ordinates
JP1	Richardson air strip, km 76 Ft. Chipewyan Rd.	57° 53.0' N, 111° 2.0' W
	Release Lake camp, 3.1km W Ft. Chipewyan Rd.	58° 4.4' N, 110° 54.4' W
PL/JP1	km 83, Ft. Chipewyan Rd.	57° 57.2' N, 111° 4.0' W
RP/JP1	Embarras airstrip, old winter road	58° 10.3′ N, 111° 11.0′ W
	Ft. Chipewyan rd. at Richardson R.	58° 3.5′ N, 110° 55.8′ W
SD	Athabasca Dunes	58° 9.0' N, 110° 54.3' W
UL/PL	Marguerite Crag & Tail Wildland Park	57° 34.0′ N, 110° 47.0′W
WF/JP2	15 km E. Embarras air strip	58° 10.3′ N, 111° 11.0′ W

# Annotated list of the Macrolepidoptera

A list of the species of butterflies and larger moths recorded thus far is given below. Notes on the significance of these new records are given. Annotations for the microlepidoptera are excluded, since data on the biology and distribution is not known for many of these. Specific date and locality data is given in Appendix 1. We have tried to comment on the abundance of each species in the study area, but because of the time-limited collecting this is not always possible. This is especially true for nocturnal moths, where many variables can affect light trap performance between sites and sampling times. Furthermore, many of the moths were represented by only one or two specimens.

#### I. BUTTERFLIES

#### **HESPERIIDAE**

Amblyscirtes vialis (W.H. Edwards) Common Roadside Skipper

A widespread species, but at the northernmost limits of its range in northeastern Alberta. Prefers moist woods and riparian habitats. Several individuals were found at the Richardson River crossing.

# Carterocephalus palaemon mandan (W.H. Edwards) Arctic Skipper

Common and widespread throughout the boreal forest. Found in one locality in the study area, in grassy openings near aspen stands along the Embarras road.

Erynnis icelus (Scudder & Burgess) Dreamy Duskywing

Common throughout the study area where aspen occurs. Widespread throughout the boreal forest.

#### **PAPILIONIDAE**

# Papilio canadensis Rothschild & Jordan Canadian Tiger Swallowtail

Found at several sites where aspen and willow occur. Probably more common than the current records indicate, as the peak flight had not yet occured. Transcontinental distribution, north to tree line.

#### **PIERIDAE**

Colias interior Scudder Pink-edged Sulphur

Widespread throughout the boreal forest, but at the northern edge of it's North American range in the study area.

Euchloe creusa (Doubleday) Northern Marble

Uncommon at one site in the study area, where the habitat consisted of mature jack pine forest with an alder understory. There are very few known boreal forest populations of this species. It is not known why these populations are so localized. This species is more common in the mountains and foothills.

#### **LYCAENIDAE**

Callophrys augustinus augustinus (Westwood) Brown Elfin

Widespread throughout the boreal forest. Uncommon in the study area, but this may reflect the earlier flight season of this species.

Callophrys niphon clarki (Freeman) Pine Elfin

Primarily a species of eastern North America, it is near the northwestern limits of it's range in the study area. Only one specimen recorded, but this undoubtedly reflects the earlier flight season, since the larval host plant, jack pine, is abundant.

Callophrys polia obscura (Ferris & Fischer) Hoary Elfin

Common throughout the boreal forest and the study area.

Celastrina ladon lucia (Kirby) Spring Azure

Probably more common earlier in the season; several slightly worn specimens were recorded from moist wooded areas. Widespread throughout the boreal forest.

#### **NYMPHALIDAE**

Boloria chariclea (Schneider) Arctic Fritillary

Common and widespread throughout most of the boreal and subarctic regions of North America.

Boloria eunomia (Esper) Bog Fritillary

A widespread, but local and uncommon species of the boreal forest. Only recorded once in the study area in a muskeg (peatland), which is the preferred habitat.

Boloria freija freija (Thunberg) Freija Fritillary

Common and widespread throughout the study area.

Boloria frigga saga (Staudinger) Frigga Fritillary

Common, but localized. Found in a willow-sedge fen along the Embarras road.

Nymphalis vau-album (Dennis & Schiffermueller) Compton Tortoiseshell

A widespread boreal species. The Compton Tortoiseshell is well known for its large population fluctuations, and is extremely rare in some years and common in others.

Polygonia faunus rusticus (W.H. Edwards) Green Comma

One record of this species from the Richardson River crossing. Widespread in coniferous and mixed wood forests throughout the boreal region.

Polygonia gracilis (Grote & Robinson) Hoary Comma

Recorded once from the Richardson river crossing. Widespread across the boreal region of North America.

Polygonia satyrus (W.H. Edwards) Satyr Comma

Widespread throughout the boreal forest. Near the northern extent of its range here.

#### **SATYRIDAE**

Erebia mancinus **Doubleday & Hewitson** Taiga Alpine Uncommon and localized. This species is restricted to black spruce-sphagnum bogs, but is widespread across the northern boreal forest. Oeneis chryxus caryi **Dyar Chryxus Arctic** One specimen recorded from the Richardson airstrip. Although the open jack pine forest habitat this species prefers is widespread, this species is apparently not common. The boreal populations (subspecies caryi) are known from less than ten localities in Alberta. Oeneis jutta ridingiana Chermock & Chermock **Jutta Arctic** Uncommon and localized in spruce bogs. Widespread throughout the boreal forest. II. MOTHS **GEOMETRIDAE** Anticlea multiferata **Many-lined Carpet** (Wlk.) Widespread throughout the boreal forest (Lafontaine & Wood 1997). Carsia sororiata (Hbn.) **Alpine Carpet** Widespread in peatland habitats throughout Boreal and subarctic Canada. Cladara limitaria (Wlk.) **Black-angled Wave** Transcontinental in distribution, but the presence of this species in the study area represents a significant northward extension of its known range; at the northern limits of its range here. Cyclophora pendulinaria **Pearly-grey Wave** (Gn.)

Dysstroma citrata (L.) Dark Marbled Carpet

A common species with a transcontinental distribution.

Boreo-transcontinental in distribution.

Gn. The Notched Wing Ennomos magnaria A widespread species which is generally common, but at the northern edge of its known range in northern Alberta. Epelis truncataria (Wlk.) **Black-banded Orange** Common in peatland habitats in the study area. Widespread throughout the boreal plain. Epirrhoe sperryi Herbulot Widespread throughout the boreal forest. Eufidonia discospilata (Wlk.) **Brown-spotted Wave** Transcontinental boreal distribution, but not previously known to occur this far north in western Canada. Eufidonia convergaria (Wlk.) Although not unexpected, the presence of this species in the study area is a substantial northward range extension from central Alberta (McGuffin 1977). The larvae feed on pines, presumably jack pine in the northern boreal forest. Eulithis testata (L.)The Chevron A widespread boreal species. Eulithis xylina (Hulst) The Phoenix Widespread throughout the boreal region. Eupithecia columbiata (Dyar)

A boreal transcontinental species; northern range extension from central Alberta (Bolte 1990).

(Hulst)

Widespread acroos Canada, north to Alaska (Bolte 1990).

Eupithecia nimbicolor

# Eupithecia russeliata

Swett

The presence of this species represents a substantial range extension from southeastern Saskatchewan, and is a new addition to the Alberta fauna (Bolte 1990). The Larvae have been recorded to feed on *Kalmia* and *Rhodora*, so this is probably an inhabitant of peatlands.

Eupithecia satyrata

(Dyar)

Widespread across Canada, north to the Yukon (Bolte 1990).

Horisme intestinata

(**Gn.**)

**Many-lined Pug** 

The many-lined pug occurs throughout the boreal region, but is at the northern limits of it's known range here.

Hydriomena ruberata

(Freyer)

Widespread throughout the boreal forest.

Lobophora nivigerata

Wlk.

**Powdered Bigwing** 

Significant northward range extension, previously known to occur as far north as central Alberta.

Mesothea incertata

(Hulst)

**Plain Emerald** 

Widespread throughout the boreal forest. Common in peatlands throughout the study area.

Metarranthis duaria

(Gn.)

**Canadian Thorn** 

This species was previously known only from the southern edge of the boreal forest; current records represent a significant range extension northward from central Alberta.

Nepytia canosaria

(Wlk.)

This species was previously known to occur as far west as eastern Saskatchewan (McGuffin, 1987), and records from the study area represent a northwest range extension. The first time this species has been recorded from Alberta.

Prochoerodes transversata (Drury)

A typical boreal species, but the study represents a significant range extension northward.

Rheumaptera hastata	(L.)	The Argent & Sable
Widespread throughout the bor	real forest.	
Semiothisa neptaria	(Gn.)	Dark-bordered Granite
Widespread throughout the box	real forest.	
Semiothisa unipunctaria	(W.S. Wright)	Pebble Granite
Widespread throughout the box	real forest.	
LASIOCAMPIDAE		
Malacosoma disstria	(Hbn.)	Forest Tent Caterpillar
A ubiquitous species found throws Near the northern edge of its ra	•	America, but restricted to deciduous forests.
Phyllodesma americana	(Harris)	American Lappet
Widespread throughout the bor	real forest.	
SPHINGIDAE		
Sphinx poecila	Steph.	Larch Sphinx
• •	oughout most of the bo	re the larval host plant, larch, is common. real region, the current record represents the (Riotte 1980).

Hemaris thysbe (F.) Hummingbird Moth

Widespread throughout the boreal forest.

Lapara bombycoides Wlk. Northern Pine Sphinx

This species was not known to occur in Alberta until recently. It is at its western range limit here. Although there are only about 3 localities from which it is known in Alberta, it is expected that it will be found throughout the northeastern part of the province where the larval host, jack pine, is common. The northernmost known population in North America.

Smerinthus jamaicensis (Drury) Twinspot Sphinx

Widespread throughout the boreal forest.

**NOTODONTIDAE** 

Furcula occidentalis (Lintner) Willow Kitten

Widespread throughout deciduous forest habitats in the boreal forest, although it is near the northern limits of its range in the study area.

ARCTIIDAE

Crambidia impura B. & McD.

This species is known from two widely separated populations, one in the southern Rocky Mountain states and one in northern B.C. and Yukon territory. The presence of this species in the study area is the first record for Alberta, and represents a marked extension in the known range of the Yukon/B.C. population.

Cisseps fulvicollis (Hbn.) Yellow-collared Scape Moth

A widespread, boreal species but only known as far north as Ft. Smith, N.W.T.

Spilosoma virginica (F.) Virginia Tiger

Previously only known to occur as far north as central Alberta. Widespread throughout most of North America.

**NOCTUIDAE** 

Abagrotis brunneipennis (Grt.)

This species is widespread across the southern boreal forest, but is relatively rare. It has only recently been added to the Alberta fauna, and is known from less than five localities. the study site represents a significant range extension, and is the northernmost known locality for this species in North America.

Abagrotis placida (Grote)

This species occurs across much of Canada, and inhabits dry or open forested areas.

Acronicta grisea Wlk. Gray Dagger Moth

Widespread throughout deciduous forest habitats in the boreal forest, although it is near the northern limits of its range in the study area.

Acronicta oblinita (J.E. Sm.) Smeared Dagger Moth

Widespread throughout wetland habitats in the boreal forest. Current records indicate a significant northward extension of the known range (Prentice 1962).

Agrotis obliqua (Sm.)

Widespread in open, dry habitats throughout the boreal forest.

Agrotis vetusta (Wlk.) Old Man Dart

Widespread across much of boreal North America, although it prefers dry, open habitats more typical of the transition and prairie zones. Usually the most common member of it's genus.

Aletia oxygala (Grote)

A widespread and common species, but at the northern limits of its known range here.

Amphipoea americana (Speyer) American Ear Moth

Transcontintal distribution, but near the northern limits of it's known range in the study area.

Anarta luteola G. & R.

A boreal species which is widespread but uncommon and specialized to peat bogs.

Anartomima secedens (Wlk.)

A northern boreal species of coniferous forests. Occurs as far south as southern Alberta (Lafontaine & Wood 1997).

Anathix puta (G. & R.) Poplar Catkin Moth

A common species with a transcontinental distribution.

Androloma maccullochi (Kirby) MacCulloch's Forester

This species is widespread across the boreal forest, but the study area is likely at the northernmost edge of its known range.

Andropolia contacta (Wlk.) Canadian Giant

A common species with a transcontinental distribution.

Apamea devastator (Brace) Destructive Quaker

A common species with a transcontinental distribution.

Apharetra dentata (Grote)

An uncommon species with a transcontinental distribution. Restricted to boreal forests.

Archanara subflava (Grote)

A species typical of wetlands. At the northern limits of its known range in the study area.

Brachylomia algens (Grote)

Uncommon but widespread across the boreal region.

Caradrina montana (Bremer)

A common species of open forests throughout the boreal and transition zones.

Catocala briseis Edwards Briseis Underwing

A relatively common species of deciduous forests, but northern Alberta is the northernmost extent of it's known distribution. This may be the northernmost member of it's genus in North America.

Celaena reniformis (Grote) Kidney-spot Rustic

A widespread species, but the study area is well north of it's known range.

Chortodes defecta (Grote)

An uncommon species of wetland habitats. At the northermost extent of it's known range in the study area.

## Drasteria adumbrata

(Behr)

# **Shadowy Arches**

The boreal populations of *D. adumbrata* (subspecies *alleni* (Grote)) are at their western range limit in eastern Alberta. The only other known locality for this species in Alberta is a historical record from the Wainwright area, dating back at least fifty years (Bowman 1951). The presence of this species in the study area represents a significant range extension from Wainwright and Lac La Ronge, SK (Hooper 1990).

#### Drasteria hudsonica

(G. & R.)

### **Northern Arches**

A western species, occuring from Alaska south along the Rocky Mountains to New Mexico, and east to Manitoba (Lafontaine & Wood 1997). The occurence of th Northern Arches in the study area is significant because this is the first record from the boreal plains region of the province; the nearest known populations occur in the prairies to the south (Wainwright area), and the foothills. This species was also recorded from the Bitumount airstrip (G. Pohl), so it is probably more widespread in dry, boreal forest habitats of northeastern Alberta. The boreal specimens appear to be closest to the nominate subspecies from the foothills, not to subspecies *heathi* (B. & McD.) Of the prairies.

#### Eurois occulta

(Linnaeus)

**Great Grey Dart** 

A common species which occurs throughout most of Canada and the western U.S.

#### Euxoa cursoria wirima Hardwick

The presence of this species is not unexpected, since the subspecies was described from Ft. Smith, N.W.T. However, the North American distribution of this holarctic species is limited to the southern Yukon and southeastern N.W.T., with one population known from the Jasper Lake Dunes in Jasper National Park. This species is specialized to habitats associated with active sand dunes.

Euxoa detersa (Wlk.) Rubbed Dart

This species is typical of areas with loose, sandy soil. It is generally common, and is known as far north as Ft. Smith, N.W.T.

#### Euxoa perpolita (Morr.)

**Polished Dart** 

The Polished Dart is also restricted to dry, sandy habitats. The study area represents a significant northern range extension, but it is unlikely this population is disjunct. The nearest known populations occur in open jack pine forests in central Alberta, and this habitat type occurs throughout the northeastern and east-central part of the province.

#### Fishia enthea Grote

This species occurs across most of southern Canada, but is very rare and localized. It is known primarily from the southern boreal forest and aspen parkland; the study area represents the northernmost record for North America.

## Hemipachnobia monochromatea (Morrison)

The occurrence of this species in the study area represents the northernmost range extension in North America. It is known from only one other locality in Alberta, although it is expected the apparent rarity of this species is a result of little collecting having been done in peatlands, which is the habitat of this species (Lafontaine 1998).

Hillia iris (Zetterstedt)

A common species with a transcontinental distribution.

Hypena humuli Harris Hop-vine Snout

An uncommon but widespread species, not previously known to occur in the northern boreal forest.

Idia aemula Hbn. Powdered Snout

A common species of coniferous forests with a transcontinental distribution.

Ipimorpha pleonectusa Grote Even-lined Sallow

A species of deciduous boreal forests, at the northern edge of its known range here.

Lacanobia radix (Wlk.)

Widespread and common throughout the boreal forest, although it is near the northern limits of its range in the study area.

Lacinipolia anguina (Grote) Snaky Arches

Widespread throughout the boreal forest, although it is probably near the northern limits of its range in the study area.

Leucania insueta Gn.

Widespread and common throughout most of Canada.

Lithacodia albidula (Gn.) **Common Midget** Widespread throughout deciduous forest habitats in the boreal forest, although it is probably near the northern limits of its range in the study area. Litholomia napaea (Morrison) A common species, but previously only know as far north as central Alberta. (Morr.) Lithomoia germana A common and widespread boreal species. Oligia egens (Wlk.) Primarily a western species, known to inhabit open, sandy areas in the prairie and aspen parkland regions. The study area is well north of it's known range, but intervening populations likely occur in sandy jack pine forests. Oligia illocata **Wandering Brocade** (Wlk.) Widespread throughout the boreal forest. Oligia mactata (Gn.) Prairie Brocade Common, but at the northern edge of it's known range in the study area. Paradiarsia littoralis (Pack.) Labrador Dart Common and widespread throughout most of Canada. Parastichtis suspecta (Hbn.) Common and widespread. Protolampra rufipectus (Morrison)

Protorthodes oviduca (Gn.) Ruddy Quaker

A common species which occurs throughout most of Canada and the western U.S.

Widespread throughout the boreal forest, although it is probably near the northern limits of its range in the study area.

Sunira verberata (Smith)

Primarily a species of western North America. A significant northward range extension.

Syngrapha epigaea (Grote) Narrow Silver Y

The known distribution of this species includes southern Canada and the Yukon, and was not previously known from the intervening area. This is a relatively rare species but typical of boreal forest, and it is expected it will eventually be found throuhgout the northern boreal forest.

Syngrapha octoscripta (Grote) Dusky Silver Y

A widespread and common species.

Syngrapha viridisigma (Grote)

A common species widespread throughout the boreal region.

Xanthia sp. nr. togata Pink-barred Sallow

A widespread species with a transcontinental distribution.

Xestia imperita (Hübner)

A species which is restricted to boreal and montane habitats, and is generally uncommon. Typical of dry, open boreal forest, and the study area is well within the known range.

Xestia praevia Lafontaine

Widespread across central Canada, but restricted to areas where the larval host plants (conifers, primarily pines) occur. The study area represents the northernmost locality known for this species' distribution.

Xestia smithii (Snellen) Smith's Dart

A widespread and common species.

Xylotype capax (Grote) Broad Sallow

A relatively rare species of open boreal forest where *Vaccinium*, it's larval hostplant, occurs. At the northern edge of its known range in the study area.

This species occurs throughout much of the boreal forest where pines, the larval host plants, occur. The record of this species from the study area represents the northermost extent of its known range.

#### **DISCUSSION**

# **Species richness**

Using butterfly species richness as an index of how many species likely inhabit the parks, we can extrapolate an estimate of the total lepidopteran species richness. With the distributions and habitats given by Bird et al. (1995), approximately 60 butterfly species should occur in the greater parks area. Since butterflies comprise about 4.5% of the total Lepidoptera fauna in northern temperate regions (Varis et al.1987), we can further extrapolate this to mean that a total of about 1300 species should be expected to occur in the parks. The relative faunal compositions can be further broken down to proportions to estimate species richness of the major family groups (Table 2). Overall, about 20% of the butterfly and moth species expected to occur in the Athabasca Plain have been recorded from the parks.

**Table 2:** Number of species of Lepidoptera known and expected to occur within the Athabasca Plain natural region.

	Taxonomic group	Known # spp.	Expected # spp.	% known
Butterflies	All Families	22	60	36.7
	Noctuidae	55	167	22.9
Macro - moths	Geometridae	27	240	16.2
	Remaining families	9	67	13.5
Micro - moths	All families	62	800	7.8
	TOTAL	175	1333	13.1

To date, 175 species of Lepidoptera have been recorded from the parks and adjacent areas of the Athabasca Plain, about 37% and 15% of the butterfly and moth species which are expected to occur here, respectively (Table 2). A higher proportion of the total butterfly fauna has been recorded because they can easily be seen and sampled during the day, and they are less diverse than the moths. The micro-moths are extremely species-rich group, and their biology and taxonomy remains poorly known; as a result, over 90% of the micro-moth fauna of the greater parks region remains to be discovered.

Additional efforts to inventory the Lepidoptera should be conducted during the periods which were not sampled here, namely late June to early August. Since species assemblages change dramatically over the course of the summer, most species which would occur in the study area were not detected during the two brief sampling periods.

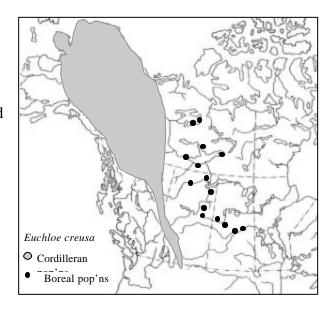
# Distribution patterns & taxa of special interest

Most of the species recorded to date are characteristic of transcontinental boreal habitats, and these species occur across much of northern North America. Many species recorded from the study area represent substantial (>200km) range extensions, and provide valuable information on species biogeography.

Several species recorded from the study area appear to be widely disjunct from the nearest known populations, but this is likely an artifact of very limited sampling throughout much of the northern boreal forest (with the possible exception of *Crambidia impura* and *Oligia egens*, see below). A good example of this is the noctuid *Hemipachnobia monochromatea*, which is restricted to peatland habitats. Although the nearest known populations occur in central Alberta and western Ontario, the required habitat is more or less continuous in the intervening areas. As such, no species endemic to the study area or obviously disjunct from their known range have so far been confirmed. However, several species are noteworthy from a conservation standpoint, which are discussed below:

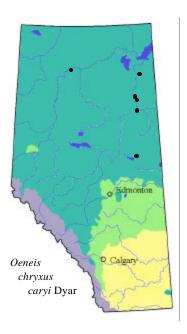
## **Northern Marble** (*Euchloe creusa* (Doubleday)

Although this species is widespread in the foothills and mountains, boreal populations are very localized and apparently not continuous with the mountain populations. There are only 6 sites in the boreal forest where this species has been collected in Alberta (Layberry et al. 1998). Our data indicates that this species may be restricted to habitats associated with mature, closed canopy pine forest, as this was the only site where it occurred. Adults were relatively common here, but absent at all other localities.



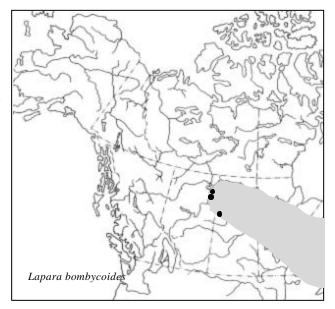
# Chryxus Arctic (Oeneis chryxus caryi Dyar)

This subspecies is widely distributed throughout the boreal forest north to treeline, although it is rare in Alberta. Because of the few known populations in Alberta, this species is currently considered 'vulnerable' (Fownes 2000). It is currently ranked as S1/S2 by ANHIC. It is likely a species which is inherently rare, since the open jack pine forest it inhabits is quite widespread. Only one specimen was recorded, despite extensive surveying in the appropriate habitat.




# **Northern Pine Sphinx** (*Lapara bombycoides*)

The Northern Pine Sphinx is known from only three sites in Alberta, two of them within the study area. Despite the apparent rarity of this species, it is likely more widespread throughout northeastern Alberta, where the larval host plant, jack pine, is common. At the northwestern limit of its known range.

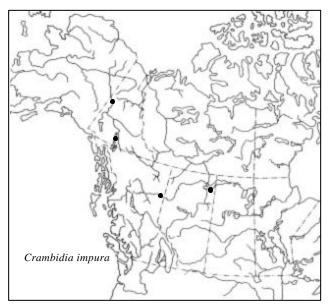


# Crambidia impura Barnes & McDunnough



Crambidia impura. Richardson River crossing, 23 Aug. 2000. D. Lawrie, coll.

This small lichen moth is an unusual addition to the fauna of the Athabasca Plain. It's known populations are widely separated, as it occurs in the southern Rocky Mountain States, northern B.C. and the Yukon (Ferguson et al. 2000). Lichen



Moths, as the name suggests, feed on lichens as larvae, and typically occur in dry, open habitats. There is a small possibility that the Athabasca population is disjunct from the B.C. and Yukon population, but sampling in intervening areas is needed. This is the first time this species has been recorded for Alberta. It almost certainly occurs in the Peace River valley of Alberta, as it is known from the B.C. side (D. Lafontaine, pers. comm.).

## **Shadowy Arches** (*Drasteria adumbrata alleni*)



1951) west to B.C.

The boreal populations of this species occur from Quebec west to Alberta. The Shadowy Arches is known from only one other locality in Alberta (Bowman 1951), and it has not been recorded in recent years (Alberta Lepidopterists' Guild, unpubl. data). It is apparently a rare species of open jack pine forests. The presence of this species in the study area represents a range extension to the northwestern limits of its range. Subspecies *saxea* occurs in the Crowsnest Pass area (Bowman

#### Euxoa cursoria wirima

This cutworm is a holarctic species, but its North American distribution is restricted to the Yukon and southwestern N.W.T. (Lafontaine 1987), with one population (possibly disjunct) known from Jasper National Park (J. Troubridge, pers. comm.). This species warrants further tracking, as its North American range is relatively restricted, and it occurs only in sand dune habitats. The study area is one of only two localities where this species has been found in the province; the nearest known population is found at the Jasper Lake dunes, over 700km southwest of the Athabasca Dunes.

### Oligia egens

The presence of this species is somewhat unusual, since it is typically a species of the prairie and transition zones to the south, and found only in the prairie provinces in Canada. *O. egens* is an uncommon to rare species, which prefers open, wooded areas with light or sandy soil. Because of its localized distribution and scarcity, it may warrant further tracking.

#### Conclusion

The inventory work conducted in the parks of the Athabasca Plain catalogued 113 species of macrolepidoptera, and 62 microlepidoptera. This is about 13% of all the species expected to occur in this region; because of the difference in peak flight periods, many species could not be sampled during the two brief inventory periods. Of the 20 butterfly species recorded, *Oeneis chryxus caryi* is currently ranked as 'sensitive' in the province (Fownes 2000). Three of the macro-moths (*Nepytia canosaria*, *Eupithecia russeliata*, *Crambidia impura*) are new additions to the provincial fauna (Lafontaine *et al*. 2000); information on the biology, taxonomy and distribution for many of the microlepidoptera is sparse or lacking, but some of these will undoubtedly prove to be new to Alberta as more information becomes available.

With the possible exception of the Northern Marble (*Euchloe creusa*), the taxa of special interest mentioned above are all restricted to habitats associated with stabilized and active sand dunes and open jack pine forest. The fauna is dominated by boreo-transcontinental species, although many are at the northern edge of their known North American range. Because of the limited sampling period of this study, additional species specialized to sand dune habitats undoubtedly await discovery.

#### Recommendations

**Future research** - Additional survey work in the parks should be conducted between late June and August, since no collections were made during this time period. The peak in moth species diversity occurs in mid to late July, while butterfly diversity is usually greatest in late June. Sampling during these time periods would therefore substantially increase the known fauna of the parks with the least field work effort.

The habitats sampled during this study focused on those unique to the parks, primarily those associated with active and stabilized sand dunes. Although these habitats are relatively species- poor compared to mixed wood and deciduous forests, the sand dune habitats yielded several species which warrant further investigation. Additional field work is needed to determine the geographical distribution of *Euxoa cursoria wirima*, *Crambidia impura* and *Oligia egens* in Alberta. The presence of these species in the study area may represent disjunct populations. Further surveying of boreal forest populations of *Oeneis chryxus caryi* and *Euchloe creusa* should be conducted to determine distributions and population sizes, before management recommendations or status assessments can be made.

The old-growth jack pine stand and adjacent wetlands approximately 15km east of the Embarras airstrip(Richardson Dunes Wildland Park, see Table 1 for co-ordinates) was particularly rich in day-flying butterflies and moths. The large number of species present here is the result of diverse habitats and plants favoured by Lepidoptera occurring in close proximity. The closed forest canopy has resulted in a high diversity of associated understory plants, which are in turn larval food plants for many species. The open willow-sedge fens which occur here also support several species not seen anywhere else which are dependent on this habitats. Any management strategies should ensure these plant communities are maintained, particularly the mature jack pine stand.

**Logistics** - Several improvements for future inventory field work have been suggested by those who participated in the insect inventory work. These include:

1) Maps - researchers participating in inventory work should have maps of the entire study area prior to arriving at the field camp. We would recommend 1:250,000 topo maps, with the target study areas and primary access routes delineated. The 1:50,000 maps provided to research parties at camp were too cumbersome (too fine of a scale, and too many sheets) for navigation, and copies were not available for every party member. Some people also expressed concern about being unable to locate the field camp and lack of directions, so detailed directions and co-ordinates would resolve this.

Vegetation polygon maps made available to party members, and distributed well ahead of the field trip, would be very useful for researchers focusing on insects, as the areas most likely to be productive can often be spotted on these maps. This would save valuable time spent scouting for different habitats and collecting sites.

# Acknowledgements

A project of this magnitude, bringing together a team of professionals from various disciplines, would not have been possible without the considerable support provided by Alberta Environment. In particular, the staff of the Northeast Boreal Region (Lac La Biche District) made this project feasible by not only providing logistical planning and support, but also assisting with field work. In particular, we would like to thank Ted Johnson and the rest of the field camp crew.

The opportunity to inventory the butterflies and moths (Lepidoptera) was made possible through an invitation from the staff of the Parks and Protected Areas Division (Alberta Natural Heritage Information Centre unit) to the members of the Alberta Lepidopterists' Guild. As a result of this, a portion of the most diverse group of insects has been catalogued in the protected areas.

This report would not have been possible without the help and enthusiasm of the Alberta Lepidopterists' Guild, particularly Dave Lawrie, Doug Macaulay, and Andrew Mitchell who collected and compiled field data. Gary Anweiler provided or confirmed most of the noctuid species identifications, and provided the specimen images. Don Lafontaine and Jim Troubridge confirmed identifications for several species. We'd also like to thank all the people who contributed specimens, especially Ted Johnson and Jon Hornung.

#### **Literature Cited**

BIRD, C.D., G.J. HILCHIE, N.G. KONDLA, E.M. PIKE AND F.A.H. SPERLING. 1995. Alberta Butterflies. Provincial Museum of Alberta, Edmonton. 347 pp.

BOLTE, K.B. 1990. Guide to the Geometridae of Canada (Lepidoptera). VI. Larentiinae. 1. Revision of the genus *Eupithecia*. Mem. Entomol. Soc. Can. #151. 253 pp.

BOWMAN, K. 1951. Annotated list of the Lepidoptera of Alberta. Can. J. Zool. 29:121-165.

COVELL, C.V. Jr. 1981. A Field Guide to the Moths of eastern North America. Houghton Mifflin. Boston. 496 pp.

DANKS, H.V. (ed). 1979. Canada and its Insect Fauna. Mem. ent. Soc. Can. 108. 573 pp.

FERGUSON, D.C., P.A. OPLER, AND M.J. SMITH. 2000. Moths of Western North America. 3. Distribution of Arctiidae of Western North America. Part 1. Text, maps, and references. C.P. Gillette Arthropod Biodiversity Museum, Ft. Collins, CO. 171 pp.

FOWNES, S.L. 2000. Status of Alberta Wildlife 2000: Preliminary Status Evaluation of the Butterflies and Skippers. Unpubl. report prepared for Alberta Environment, Fisheries & Wildlife Management Division, Edmonton.

HANDFIELD, L. 1999. Le guide des papillons du Québec. Version populaire. Broquet. Ottawa. 536 pp. + 123 plates.

HOOPER, R. 1990. Check-list of the moths of Saskatchewan. Part 5: Arches moths, Similar-wings, Grass moths, and Underwings (Catocalinae). Blue Jay 48(2): 79-83.

JONES, J.R.J LLEWELLYN.1951. An Annotated Check List of the Macrolepidoptera of British Columbia. Entomological Society of B.C. occassional paper #1. 148pp.

LAFONTAINE, J.D. 1987. Noctuoidea, Noctuidae (part), Noctuinae (Part - *Euxoa*) in Dominick, R. B., et al. The Moths of America North of Mexico, Fascicle 27.2.

LAFONTAINE, J.D. 1998. Noctuoidea, Noctuidae (part) *in* Dominick, R. B., et al. The Moths of America North of Mexico, fascicle 27.3.

LAFONTAINE, J.D., J. TROUBRIDGE & G.G. ANWEILER. 2000. Butterflies and moths of the Prairie Ecozone. *In prep*.

LAFONTAINE, J.D. & D.M. WOOD. 1997. Butterflies and Moths of the Yukon. *In* H.V. Danks & J.A. Downes (eds.), Insects of the Yukon. Biological Survey of Canada (Terrestrial Arthropods), Ottawa. 1034 pp

LAYBERRY, R.A., P.W. HALL, & J.D. LAFONTAINE. 1998. The Butterflies of Canada. University of Toronto Press, Toronto. 280pp.

MCGUFFIN, W.C. 1977. Guide to the Geometridae of Canada (Lepidoptera). II. Subfamily Ennominae. 2. Memoirs of the Entomol. Soc. Can. #101. 191pp.

MCGUFFIN, W.C. 1987. Guide to the Geometridae of Canada (Lepidoptera). II. Subfamily Ennominae. 4. Memoirs of the Entomol. Soc. Can. #138. 182pp.

RIOTTE, J.C.E 1980. *Sphinx poecila*, a valid North American hawkmoth species (Lepidoptera: Sphingidae). Great Lakes Entomologist 13(3): 115-130.

STRONG, W. & K.R. LEGGAT. 1992. Ecoregions of Alberta. Alberta Forestry Lands and Wildlife, Edmonton, Alberta. 59 pp.

VARIS, V., J. JALAVA, & J. KYRKI. 1987. Check-list of Finnish Lepidoptera. Notulae Ent. 67:49-118.

Family	Species	Auth.	Notes	Date	Locality	Lat./Long.	Collector
Blastobasidae	Holcocera immaculella	(McD.)		13-Jun-00	Richardson R. crossing, Ft. Chipewyan winter rd.	58-3.5' N, 110-55.8' W	G. Pohl
Bucculatricidae	Bucculatrix canadensisella	Cham.	(det. uncertain)	13-Jun-00	Richardson R. crossing, Ft. Chipewyan winter rd.	58-3.5' N, 110-55.8' W	G. Pohl
Cosmopterigidae	Limnaecia phragmitella	Stainton		21-Aug-00	Richardson R. crossing, Ft. Chipewyan winter rd.	58-3.5' N, 110-55.8' W	D.Lawrie / D.Macaulay
Gelechiidae	Anacampsis innocuella	(Zell.)	(det. uncertain)	15-Jun-00	Gogo L., Richardson fire tower, Km 76 Ft. Chipewyan Rd.	57-53.0' N, 111-2.0' W	G. Pohl
Selechiidae	Chionodes boreas	Hodges		13-Jun-00	Richardson R. crossing, Ft. Chipewyan winter rd.	58-3.5' N, 110-55.8' W	G. Pohl
Gelechiidae	Chionodes sp. A			21-Aug-00	Richardson R. crossing, Ft. Chipewyan winter rd.	58-3.5' N, 110-55.8' W	D.Lawrie / D.Macaulay
Selechiidae	Chionodes sp. A			22-Aug-00	Release Lake Camp 3.1 km w. Winter rd.	58-4.4' N,110-54.4' W	D.Lawrie / D.Macaulay
Selechiidae	Chrysoesthia sp nr. ligulacella	(Clem.)		12-Jun-00	km120, Ft. Chipewyan winter rd.		G. Pohl
Selechiidae	Coleotechnites florae	(Free.)		21-Aug-00	Richardson R. crossing, Ft. Chipewyan winter rd.	58-3.5' N, 110-55.8' W	D.Lawrie / D.Macaulay
Gelechiidae	Coleotechnites starki	(Free.)	(det. uncertain)	13-Jun-00	Richardson R. crossing, Ft. Chipewyan winter rd.	58-3.5' N, 110-55.8' W	G. Pohl
Gelechiidae	Coleotechnites starki	(Free.)	(det. uncertain)	15-Jun-00	Gogo L., Richardson fire tower, Km 76 Ft. Chipewyan Rd.	57-53.0' N, 111-2.0' W	G. Pohl
Gelechiidae	Filatima abactella	(Clarke)		13-Jun-00	Richardson R. crossing, Ft. Chipewyan winter rd.	58-3.5' N, 110-55.8' W	G. Pohl
Gelechiidae	Gelechiidae sp. 1		(too damaged to I.D.)	21-Aug-00	Richardson R. crossing, Ft. Chipewyan winter rd.	58-3.5' N, 110-55.8' W	D.Lawrie / D.Macaulay
Gelechiidae	Gelechiidae sp. 2			15-Jun-00	Gogo L., Richardson fire tower, Km 76 Ft. Chipewyan Rd.	57-53.0' N, 111-2.0' W	G. Pohl
Selechiidae	Gnorimoschema sp. nr. albangulatum	Braun	(det. uncertain)	16-Jun-00	Richardson firetower airstrip, Ft. Chipwyan winter rd.	57-53.0' N, 111-2.0' W	G. Pohl
Gelechiidae	Gelechiidae sp. 3			13-Jun-00	Richardson R. crossing, Ft. Chipewyan winter rd.	58-3.5' N, 110-55.8' W	G. Pohl
Gelechiidae	Gelechiidae sp. 4			12-Jun-00	Athabasca Dunes, Maybelle River Park	58-9.0' N, 110-54.3' W	G. Pohl
Selechiidae	Gelechiidae sp. 4			13-Jun-00	Richardson R. crossing, Ft. Chipewyan winter rd.	58-3.5' N, 110-55.8' W	G. Pohl
Selechiidae	Gelechiidae sp. 4			15-Jun-00	Gogo L., Richardson fire tower, Km 76 Ft. Chipewyan Rd.	57-53.0' N, 111-2.0' W	G. Pohl
Selechiidae	Gelechiidae sp. 5			13-Jun-00	Richardson R. crossing, Ft. Chipewyan winter rd.	58-3.5' N, 110-55.8' W	G. Pohl

15-Jun-00

Gelechiidae

Chionodes mediofuscella

(Clem.)

(det. uncertain)

Gogo L., Richardson fire tower, Km 76 Ft.

Chipewyan Rd.

57-53.0' N, 111-2.0' W

G. Pohl

Family	Species	Auth.	Notes	Date	Locality	Lat./Long.	Collector
Gelechiidae	Lita sexpunctella	(Fab.)		13-Jun-00	10km N. Richardson fire tower, km83 Ft. Chipewyan winter rd.	57-57.2' N, 111-4.0' W	G. Pohl
Gelechiidae	Lita sexpunctella	(Fab.)		15-Jun-00	Marguerite Crag & Tail Wildland Park	57-42.0' N, 110-20' W	G. Pohl
Gelechiidae	Neotelphusa praefixa	(Braun)	(det. uncertain)	15-Jun-00	Marguerite Crag & Tail Wildland Park	57-42.0' N, 110-20' W	G. Pohl
Gelechiidae	Xenolechia aethiops	(H. & W.)		13-Jun-00	Richardson R. crossing, Ft. Chipewyan winter rd.	58-3.5' N, 110-55.8' W	G. Pohl
Gelechiidae	Xenolechia aethiops	(H. & W.)		15-Jun-00	Gogo L., Richardson fire tower, Km 76 Ft. Chipewyan Rd.	57-53.0' N, 111-2.0' W	G. Pohl
Gracillariidae	Caloptilia alnivorella	(Cham.)		21-Aug-00	Richardson R. crossing, Ft. Chipewyan winter rd.	58-3.5' N, 110-55.8' W	D.Lawrie / D.Macaulay
Gracillariidae	Micrurapteryx salicifoliella	(Cham.)		13-Jun-00	Richardson R. crossing, Ft. Chipewyan winter rd.	58-3.5' N, 110-55.8' W	G. Pohl
Gracillariidae	Micrurapteryx salicifoliella	(Cham.)		15-Jun-00	Gogo L., Richardson fire tower, Km 76 Ft. Chipewyan Rd.	57-53.0' N, 111-2.0' W	G. Pohl
Gracillariidae	Micrurapteryx salicifoliella	(Cham.)		15-Jun-00	Marguerite Crag & Tail Wildland Park	57-42.0' N, 110-20' W	G. Pohl
Hepialidae	Gazoryctra hyperborea	(Mosch.)		21-Aug-00	Richardson R. crossing, Ft. Chipewyan winter rd.	58-3.5' N, 110-55.8' W	D. Lawrie
Oecophoridae	Agonopterix canadensis	(Bsk.)	(det. uncertain)	13-Jun-00	Richardson R. crossing, Ft. Chipewyan winter rd.	58-3.5' N, 110-55.8' W	G. Pohl
Pyralidae	Crambus alienellus	(Zinck.)		13-Jun-00	10km N. Richardson fire tower, km83 Ft. Chipewyan winter rd.	57-57.2' N, 111-4.0' W	G. Pohl
Pyralidae	Chrysoteuchia topiaria	(Zell.)		13-Jun-00	10km N. Richardson fire tower, km83 Ft. Chipewyan winter rd.	57-57.2' N, 111-4.0' W	G. Pohl
Pyralidae	Chrysoteuchia topiaria	(Zell.)		15-Jun-00	Marguerite Crag & Tail Wildland Park	57-42.0' N, 110-20' W	G. Pohl
Pyralidae	Raphiptera argillaceella	(Pack.)		13-Jun-00	10km N. Richardson fire tower, km83 Ft. Chipewyan winter rd.	57-57.2' N, 111-4.0' W	G. Pohl
Pyralidae	Raphiptera argillaceella	McD.		13-Jun-00	Richardson R. crossing, Ft. Chipewyan winter rd.	58-3.5' N, 110-55.8' W	G. Pohl
Pyralidae	Raphiptera argillaceella	McD.		15-Jun-00	Marguerite Crag & Tail Wildland Park	57-42.0' N, 110-20' W	G. Pohl
Pyralidae	Raphiptera argillaceella	McD.		21-Aug-00	Richardson R. crossing, Ft. Chipewyan winter rd.	58-3.5' N, 110-55.8' W	D.Lawrie / D.Macaulay
Pyralidae	Crambus perlellus	(Scopoli)		22-Aug-00	Release Lake Camp 3.1 km w. Winter rd.	58-4.35' N, 110-54.4' W	D.Lawrie / D.Macaulay
Pyralidae	Eudonia albertalis	(Dyar)		13-Jun-00	Richardson R. crossing, Ft. Chipewyan winter rd.	58-3.5' N, 110-55.8' W	G. Pohl
Pyralidae	Eudonia albertalis	(Dyar)		15-Jun-00	Marguerite Crag & Tail Wildland Park	57-42.0' N, 110-20' W	G. Pohl

Appendix 1. Lepi	doptera species (micro-lepidoptera) col	lected in or I	near three wildlan	d parks in the	Canadian Shield of northeast Alberta during	2000.	
Family	Species	Auth.	Notes	Date	Locality	Lat./Long.	Collector
Pyralidae	Eudonia albertalis	(Dyar)		15-Jun-00	Marguerite Crag & Tail Wildland Park	57-42.0' N, 110-20' W	G. Pohl
Pyralidae	Eudonia lugubralis	(Wlk.)	(det. uncertain)	12-Jun-00	km120, Ft. Chipewyan winter rd.		G. Pohl
Pyralidae	Evergestis simulatilis	(Grt.)		21-Aug-00	Richardson R. crossing, Ft. Chipewyan winter rd.	58-3.5' N, 110-55.8' W	D.Lawrie / D.Macaulay
Pyralidae	Loxostege commixtalis	(Wlk.)		14-Jun-00	Richardson River Dunes Wildland Park, ~15km E. Embarras airstrip	58-10.3' N, 111-11.0' W	G. Pohl
Pyralidae	Munroessa icciusalis	(Wlk.)		23-Aug-00	Athabasca Dunes, Maybelle River Park	58-9.0' N, 110-54.3' W	D.Lawrie / D.Macaulay
Pyralidae	Dasypyga alternosquamella	Rag.		16-Jun-00	Richardson firetower airstrip, Ft. Chipwyan winter rd.	57-53.0' N, 111-2.0' W	G. Pohl
Tineidae	Tanysaccus sp. nr. unipunctellus	Davis		15-Jun-00	Gogo L., Richardson fire tower, Km 76 Ft. Chipewyan Rd.	57-53.0' N, 111-2.0' W	G. Pohl
Sesiidae	Sesia tibialis			16-Jun-00	Gogo L., Richardson fire tower, Km 76 Ft. Chipewyan Rd.	57-53.0' N, 111-2.0' W	C. Schmidt
Tortricidae	Acleris nigrolinae	(Rob.)		12-Jun-00	km120, Ft. Chipewyan winter rd.		G. Pohl
Tortricidae	Acleris oxycoccana	(Pack.)		23-Aug-00	Athabasca Dunes, Maybelle River Park	58-9.0' N, 110-54.3' W	D.Lawrie / D.Macaulay
Tortricidae	Acleris nr. fimbriana	(N.R.)		13-Jun-00	Richardson R. crossing, Ft. Chipewyan winter rd.	58-3.5' N, 110-55.8' W	G. Pohl
Tortricidae	Acleris nr. fimbriana			22-Aug-00	Release Lake Camp 3.1 km w. Winter rd.	58-4.35' N, 110-54.4' W	D.Lawrie / D.Macaulay
Tortricidae	Acleris subnivana	Wlk.		15-Jun-00	Gogo L., Richardson fire tower, Km 76 Ft. Chipewyan Rd.	57-53.0' N, 111-2.0' W	G. Pohl
Tortricidae	Ancylis goodelliana	(Fern.)	(det. uncertain)	13-Jun-00	Richardson R. crossing, Ft. Chipewyan winter rd.	58-3.5' N, 110-55.8' W	G. Pohl
Tortricidae	Ancylis laciniana	(Zell.)		13-Jun-00	Richardson R. crossing, Ft. Chipewyan winter rd.	58-3.5' N, 110-55.8' W	G. Pohl
Tortricidae	Ancylis mediofasciana	(Clem.)		15-Jun-00	Marguerite Crag & Tail Wildland Park	57-42.0' N, 110-20' W	G. Pohl
Tortricidae	Ancylis subaequana	(Zell.)	(det. uncertain)	13-Jun-00	Richardson R. crossing, Ft. Chipewyan winter rd.	58-3.5' N, 110-55.8' W	G. Pohl
Tortricidae	Ancylis unguicella	(L.)		12-Jun-00	Marguerite Crag & Tail Wildland Park	57-34.0' N, 110-47.0'W	C. Schmidt
Tortricidae	Ancylis unguicella	(L.)		14-Jun-00	Gogo L., Richardson fire tower, Km 76 Ft. Chipewyan Rd.	57-53.0' N, 111-2.0' W	G. Pohl
Tortricidae	Ancylis unguicella	(L.)		15-Jun-00	Gogo L., Richardson fire tower, Km 76 Ft. Chipewyan Rd.	57-53.0' N, 111-2.0' W	G. Pohl
Tortricidae	Archips alberta	McD.		21-Aug-00	Richardson R. crossing, Ft. Chipewyan winter rd.	58-3.5' N, 110-55.8' W	D.Lawrie / D.Macaulay

Family	Species	Auth.	Notes	Date	Locality	Lat./Long.	Collector
Tortricidae	Cydia toreuta	(Grt.)	(det. uncertain)	16-Jun-00	Richardson firetower airstrip, Ft. Chipwyan winter rd.	57-53.0' N, 111-2.0' W	G. Pohl
Tortricidae	Ancylis carbonana	Heinr.		15-Jun-00	Marguerite Crag & Tail Wildland Park	57-42.0' N, 110-20' W	G. Pohl
Tortricidae	Epinotia criddleana	(Kft.)		21-Aug-00	Richardson R. crossing, Ft. Chipewyan winter rd.	58-3.5' N, 110-55.8' W	D.Lawrie / D.Macaulay
Tortricidae	Epinotia nisella	(Clerck)		21-Aug-00	Richardson R. crossing, Ft. Chipewyan winter rd.	58-3.5' N, 110-55.8' W	D.Lawrie / D.Macaulay
Tortricidae	Epinotia nr. medioplagata	(WIsm.)		21-Aug-00	Richardson R. crossing, Ft. Chipewyan winter rd.	58-3.5' N, 110-55.8' W	D.Lawrie / D.Macaulay
Tortricidae	Epinotia nr. medioplagata	(WIsm.)		22-Aug-00	Release Lake Camp 3.1 km w. Winter rd.	58-4.35' N,110-54.4' W	D.Lawrie / D.Macaulay
Tortricidae	Epinotia radicana	(Heinr.)		12-Jun-00	Marguerite Crag & Tail Wildland Park	57-34.0' N, 110-47.0'W	C. Schmidt
Tortricidae	Epinotia radicana	(Heinr.)		13-Jun-00	10km N. Richardson fire tower, km83 Ft. Chipewyan winter rd.	57-57.2' N, 111-4.0' W	G. Pohl
Tortricidae	Eucosma sp. A			15-Jun-00	Gogo L., Richardson fire tower, Km 76 Ft. Chipewyan Rd.	57-53.0' N, 111-2.0' W	G. Pohl
Tortricidae	Gypsonoma fasciolana	(Clem.)		15-Jun-00	Gogo L., Richardson fire tower, Km 76 Ft. Chipewyan Rd.	57-53.0' N, 111-2.0' W	G. Pohl
Tortricidae	Hedya separatana	(Kft.)		13-Jun-00	Richardson R. crossing, Ft. Chipewyan winter rd.	58-3.5' N, 110-55.8' W	G. Pohl
Tortricidae	Lobesia piceana	Free.		12-Jun-00	Marguerite Crag & Tail Wildland Park	57-34.0' N, 110-47.0'W	C. Schmidt
Tortricidae	Pandemis canadana	Kft.		21-Aug-00	Richardson R. crossing, Ft. Chipewyan winter rd.	58-3.5' N, 110-55.8' W	D.Lawrie / D.Macaulay
Tortricidae	Phaneta sp.			22-Aug-00	Release Lake Camp 3.1 km w. Winter rd.	58-4.35' N, 110-54.4' W	D.Lawrie / D.Macaulay
Tortricidae	Sparganothis sulphureana	(Clem.)		22-Aug-00	Release Lake Camp 3.1 km w. Winter rd.	58-4.35' N,110-54.4' W	D.Lawrie / D.Macaulay
Tortricidae	Syndemis afflictana	(Wlk.)		13-Jun-00	10km N. Richardson fire tower, km83 Ft. Chipewyan winter rd.	57-57.2' N, 111-4.0' W	G. Pohl
Tortricidae	Tortricidae sp. A			14-Jun-00	Gogo L., Richardson fire tower, Km 76 Ft. Chipewyan Rd.	57-53.0' N, 111-2.0' W	G. Pohl
Tortricidae	Tortricidae sp. A			16-Jun-00	Richardson firetower airstrip, Ft. Chipwyan winter rd.	57-53.0' N, 111-2.0' W	G. Pohl
Ypsolophidae	Plutella sp. nr. haasi	Stdgr.		21-Aug-00	Richardson R. crossing, Ft. Chipewyan winter rd.	58-3.5' N, 110-55.8' W	D.Lawrie / D.Macaulay

Appendix 2. Lepid	doptera species (macro-lepidop	tera) collected in	n or near three wildland pa	arks in the Canadian Shield of northeast Alberta dur	ing 2000.	
Family	Species	Auth.	Notes Date	Locality	Lat./Long.	Collector
Hesperiidae	Amblyscirtes vialis	(W.H. Edw.)	13-Jun-00	Richardson R. crossing, Ft. Chipewyan winter rd.	58-3.5' N, 110-55.8' W	C. Schmidt
Hesperiidae	Carterocephalus palaemon	(Pallas)	14-Jun-00	Richardson River Dunes Wildland Park, ~15km E. Embarras airstrip	58-10.3' N, 111-11.0' W	C. Schmidt
Hesperiidae	Erynnis icelus	(S. & B.)	12-Jun-00	Marguerite Crag & Tail Wildland Park	57-34.0' N, 110-47.0'W	C. Schmidt
Hesperiidae	Erynnis icelus	(S. & B.)	13-Jun-00	10km N. Richardson fire tower, km83 Ft. Chipewyan winter rd.	57-57.2' N, 111-4.0' W	C. Schmidt
Hesperiidae	Erynnis icelus	(S. & B.)	13-Jun-00	Richardson R. crossing, Ft. Chipewyan winter rd.	58-3.5' N, 110-55.8' W	C. Schmidt
Hesperiidae	Erynnis icelus	(S. & B.)	14-Jun-00	Richardson River Dunes Wildland Park, ~15km E. Embarras airstrip	58-10.3' N, 111-11.0' W	C. Schmidt
Hesperiidae	Erynnis icelus	(S. & B.)	15-Jun-00	Marguerite Crag & Tail Wildland Park	57-42.0' N, 110-20' W	C. Schmidt
Hesperiidae	Erynnis icelus	(S. & B.)	16-Jun-00	Gogo L., Richardson fire tower, Km 76 Ft. Chipewyan Rd.	57-53.0' N, 111-2.0' W	C. Schmidt
Lycaenidae	Callophrys augustinus	(West.)	12-Jun-00	Marguerite Crag & Tail Wildland Park	57-34.0' N, 110-47.0'W	C. Schmidt
Lycaenidae	Callophrys augustinus	(West.)	13-Jun-00	10km N. Richardson fire tower, km83 Ft. Chipewyan winter rd.	57-57.2' N, 111-4.0' W	C. Schmidt
Lycaenidae	Callophrys augustinus	(Westwood)	12-Jun-00	Embarras airstrip, Ft. Chipewyan winter Rd.	58-12.0' N, 111-23' W	G. Pohl
Lycaenidae	Callophrys augustinus	(Westwood)	16-Jun-00	Gogo L., Richardson fire tower, Km 76 Ft. Chipewyan Rd.	57-53.0' N, 111-2.0' W	G. Pohl
Lycaenidae	Callophrys niphon		14-Jun-00	Richardson River Dunes Wildland Park, ~15km E. Embarras airstrip	58-10.3' N, 111-11.0' W	C. Schmidt
Lycaenidae	Callophrys niphon		16-Jun-00	Gogo L., Richardson fire tower, Km 76 Ft. Chipewyan Rd.	57-53.0' N, 111-2.0' W	G. Pohl
Lycaenidae	Callophrys polia	(C. & W.)	13-Jun-00	Richardson R. crossing, Ft. Chipewyan winter rd.	58-3.5' N, 110-55.8' W	C. Schmidt
Lycaenidae	Callophrys polia	(C. & W.)	14-Jun-00	Richardson River Dunes Wildland Park, ~15km E. Embarras airstrip	58-10.3' N, 111-11.0' W	C. Schmidt
Lycaenidae	Callophrys polia	(C. & W.)	16-Jun-00	Gogo L., Richardson fire tower, Km 76 Ft. Chipewyan Rd.	57-53.0' N, 111-2.0' W	C. Schmidt
Lycaenidae	Celastrina ladon	(Cramer)	12-Jun-00	Marguerite Crag & Tail Wildland Park	57-34.0' N, 110-47.0'W	C. Schmidt
Lycaenidae	Celastrina ladon	(Cramer)	14-Jun-00	Richardson River Dunes Wildland Park, ~15km E. Embarras airstrip	58-10.3' N, 111-11.0' W	C. Schmidt
Nymphalidae	Boloria chariclea	(Schneider)	22-Aug-00	Richardson R. crossing, Ft. Chipewyan winter rd.	58-3.5' N, 110-55.8' W	D.Macaulay
Nymphalidae	Boloria chariclea	(Schneider)	23-Aug-00	Marguerite Crag & Tail Wildland Park	57-43.1 N 110-20.0W	D.Macaulay

Appendix 2. Lepi	doptera species (macro-lepido	optera) collected i	n or near thr	ee wildland pa	arks in the Canadian Shield of northeast Alberta dur	ring 2000.	
Family	Species	Auth.	Notes	Date	Locality	Lat./Long.	Collector
Nymphalidae	Boloria chariclea	(Schneider)		23-Aug-00	Maybelle Dunes - helicopter	57-43' N, 110-20' W	D. Lawrie
Nymphalidae	Boloria eunomia	(Esper)		19-Jun-00	Maybelle muskeg, Old winter rd.		T. Johnson
Nymphalidae	Boloria freija	(Thun.)		12-Jun-00	Marguerite Crag & Tail Wildland Park	57-34.0' N, 110-47.0'W	C. Schmidt
Nymphalidae	Boloria freija	(Thun.)		13-Jun-00	10km N. Richardson fire tower, km83 Ft. Chipewyan winter rd.	57-57.2' N, 111-4.0' W	C. Schmidt
Nymphalidae	Boloria freija	(Thun.)		13-Jun-00	Richardson R. crossing, Ft. Chipewyan winter rd.	58-3.5' N, 110-55.8' W	C. Schmidt
Nymphalidae	Boloria freija	(Thun.)		15-Jun-00	Marguerite Crag & Tail Wildland Park	57-42.0' N, 110-20' W	C. Schmidt
Nymphalidae	Boloria freija	(Thun.)		14-Jun-00	Richardson River Dunes Wildland Park, ~15km E. Embarras airstrip	58-10.3' N, 111-11.0' W	G. Pohl
Nymphalidae	Boloria frigga	(Thun.)		14-Jun-00	Richardson River Dunes Wildland Park, ~15km E. Embarras airstrip	58-10.3' N, 111-11.0' W	C. Schmidt
Nymphalidae	Limenitis arthemis	(Drury)	Larva on aspen	14-Jun-00	Richardson River Dunes Wildland Park, ~15km E. Embarras airstrip	58-10.3' N, 111-11.0' W	A. Mitchell
Nymphalidae	Nymphalis vaualbum	(D. & S.)		17-Jun-00	Net Lake		Anon.
Nymphalidae	Polygonia faunus	(W.H. Edw.)		13-Jun-00	Richardson R. crossing, Ft. Chipewyan winter rd.	58-3.5' N, 110-55.8' W	C. Schmidt
Nymphalidae	Polygonia gracilis	(G. & R.)		14-Jun-00	Richardson River Dunes Wildland Park, ~15km E. Embarras airstrip	58-10.3' N, 111-11.0' W	G. Pohl
Nymphalidae	Polygonia gracilis	(G. & R.)		22-Aug-00	Richardson R. crossing, Ft. Chipewyan winter rd.	58-3.5' N, 110-55.8' W	D.Macaulay
Nymphalidae	Polygonia satyrus	(W.H. Edw.)		23-Aug-00	Marguerite Crag & Tail Wildland Park	57-43.1 N 110-20.0W	D.Macaulay
Papilionidae	Papilio canadensis	R. & J.		16-Jun-00	Gogo L., Richardson fire tower, Km 76 Ft. Chipewyan Rd.	57-53.0' N, 111-2.0' W	C. Schmidt
Papilionidae	Papilio canadensis	R. & J.		14-Jun-00	Embarras airstrip, Ft. Chipewyan winter Rd.	58-12.0' N, 111-23' W	T. Johnson
Pieridae	Colias interior	Scudder		21-Aug-00	Richardson R. crossing, Ft. Chipewyan winter rd.	58-3.5' N, 110-55.8' W	D. Lawrie
Pieridae	Colias interior	Scudder		23-Aug-00	Marguerite Crag & Tail Wildland Park	57-43.1 N 110-20.0W	D.Macaulay
Pieridae	Euchloe creusa	Dbdy.		14-Jun-00	Richardson River Dunes Wildland Park, ~15km E. Embarras airstrip	58-10.3' N, 111-11.0' W	C. Schmidt
Satyridae	Erebia mancinus	D. & H.		13-Jun-00	10km N. Richardson fire tower, km83 Ft. Chipewyan winter rd.	57-57.2' N, 111-4.0' W	C. Schmidt
Satyridae	Oeneis chryxus	(D. & H.)		16-Jun-00	Gogo L., Richardson fire tower, Km 76 Ft. Chipewyan Rd.	57-53.0' N, 111-2.0' W	C. Schmidt

Appendix 2. Lepid	doptera species (macro-lepidop	tera) collected i	n or near thr	ee wildland p	arks in the Canadian Shield of northeast Alberta duri	ing 2000.	
Family	Species	Auth.	Notes	Date	Locality	Lat./Long.	Collector
Satyridae	Oeneis jutta	(Hbn.)		13-Jun-00	10km N. Richardson fire tower, km83 Ft. Chipewyan winter rd.	57-57.2' N, 111-4.0' W	C. Schmidt
Arctiidae	Cisseps fulvicollis	(Hübner)		21-Aug-00	Richardson R. crossing, Ft. Chipewyan winter rd.	58-3.5' N, 110-55.8' W	D. Lawrie
Arctiidae	Crambidia impura	B. & McD.		21-Aug-00	Release Lake Camp 3.1 km w. Winter rd.	58-4.35' N, 110-54.4' W	D.Macaulay
Arctiidae	Crambidia impura	B. & McD.		21-Aug-00	Richardson R. crossing, Ft. Chipewyan winter rd.	58-3.5' N, 110-55.8' W	D. Lawrie
Arctiidae	Crambidia impura	B. & McD.		22-Aug-00	Richardson R. crossing, Ft. Chipewyan winter rd.	58-3.5' N, 110-55.8' W	D.Macaulay
Arctiidae	Spilosoma virginica	(F.)		14-Jun-00	Richardson River Dunes Wildland Park, ~15km E. Embarras airstrip	58-10.3' N, 111-11.0' W	G. Pohl
Geometridae	Anticlea multiferata	(Wlk.)		15-Jun-00	Marguerite Crag & Tail Wildland Park	57-42.0' N, 110-20' W	C. Schmidt
Geometridae	Carsia sororiata	(Hbn.)		23-Aug-00	Marguerite Crag & Tail Wildland Park	57-43.1 N 110-20.0W	D.Macaulay
Geometridae	Cladara limitaria	(Wlk.)		13-Jun-00	10km N. Richardson fire tower, km83 Ft. Chipewyan winter rd.	57-57.2' N, 111-4.0' W	C. Schmidt
Geometridae	Cyclophora pendulinaria	(Gn.)		13-Jun-00	Richardson R. crossing, Ft. Chipewyan winter rd.	58-3.5' N, 110-55.8' W	C. Schmidt
Geometridae	Cyclophora pendulinaria	(Gn.)		15-Jun-00	Marguerite Crag & Tail Wildland Park	57-42.0' N, 110-20' W	G. Pohl
Geometridae	Dysstroma citrata	(L.)		23-Aug-00	Athabasca Dunes, Maybelle River Park	58-9.0' N, 110-54.3' W	D.Macaulay
Geometridae	Ennomos magnaria	Gn.		21-Aug-00	Richardson R. crossing, Ft. Chipewyan winter rd.	58-3.5' N, 110-55.8' W	D. Lawrie
Geometridae	Epelis truncataria	(Wlk.)		12-Jun-00	Marguerite Crag & Tail Wildland Park	57-34.0' N, 110-47.0'W	C. Schmidt
Geometridae	Epelis truncataria	(Wlk.)		14-Jun-00	Richardson River Dunes Wildland Park, ~15km E. Embarras airstrip	58-10.3' N, 111-11.0' W	G. Pohl
Geometridae	Epelis truncataria	(Wlk.)		15-Jun-00	Marguerite Crag & Tail Wildland Park	57-42.0' N, 110-20' W	C. Schmidt
Geometridae	Epelis truncataria	(Wlk.)		16-Jun-00	Gogo L., Richardson fire tower, Km 76 Ft. Chipewyan Rd.	57-53.0' N, 111-2.0' W	G. Pohl
Geometridae	Epirrhoe sperryi	Herbulot		13-Jun-00	Richardson R. crossing, Ft. Chipewyan winter rd.	58-3.5' N, 110-55.8' W	C. Schmidt
Geometridae	Eufidonia convergaria	(Wlk.)		13-Jun-00	Richardson R. crossing, Ft. Chipewyan winter rd.	58-3.5' N, 110-55.8' W	G. Pohl

Appendix 2. Lepi	doptera species (macro-lepido	optera) collected i	n or near three wildland pa	arks in the Canadian Shield of northeast Alberta de	uring 2000.	
Family	Species	Auth.	Notes Date	Locality	Lat./Long.	Collector
Geometridae	Eufidonia convergaria	(Wlk.)	14-Jun-00	Richardson River Dunes Wildland Park, ~15km E. Embarras airstrip	58-10.3' N, 111-11.0' W	G. Pohl
Geometridae	Eufidonia convergaria	(Wlk.)	15-Jun-00	Marguerite Crag & Tail Wildland Park	57-42.0' N, 110-20' W	G. Pohl
Geometridae	Eufidonia convergaria	(Wlk.)	16-Jun-00	Athabasca Dunes, Maybelle River Park	58-9.0' N, 110-54.3' W	G. Pohl
Geometridae	Eufidonia discospilata	(Wlk.)	12-Jun-00	km120, Ft. Chipewyan winter rd.		G. Pohl
Geometridae	Eufidonia discospilata	(Wlk.)	14-Jun-00	Richardson River Dunes Wildland Park, ~15km E. Embarras airstrip	58-10.3' N, 111-11.0' W	G. Pohl
Geometridae	Eulithis testata	(L.)	22-Aug-00	Release Lake Camp 3.1 km w. Winter rd.	58-4.35' N, 110-54.4' W	D.Macaulay
Geometridae	Eulithis xylina	(Hulst)	21-Aug-00	Release Lake Camp 3.1 km w. Winter rd.	58-4.35' N, 110-54.4' W	D.Macaulay
Geometridae	Eupithecia columbiata	Dyar	13-Jun-00	Richardson R. crossing, Ft. Chipewyan winter rd.	58-3.5' N, 110-55.8' W	G. Pohl
Geometridae	Eupithecia nimbicolor	(Hulst)	12-Jun-00	km120, Ft. Chipewyan winter rd.		G. Pohl
Geometridae	Eupithecia nimbicolor	(Hulst)	13-Jun-00	Richardson R. crossing, Ft. Chipewyan winter rd.	58-3.5' N, 110-55.8' W	G. Pohl
Geometridae	Eupithecia russeliata	Swett	13-Jun-00	Richardson R. crossing, Ft. Chipewyan winter rd.	58-3.5' N, 110-55.8' W	G. Pohl
Geometridae	Eupithecia satyrata	(Hbn.)	13-Jun-00	Richardson R. crossing, Ft. Chipewyan winter rd.	58-3.5' N, 110-55.8' W	G. Pohl
Geometridae	Horisme intestinata	(Gn.)	13-Jun-00	Richardson R. crossing, Ft. Chipewyan winter rd.	58-3.5' N, 110-55.8' W	C. Schmidt
Geometridae	Hydriomena furcata	(Thunb.)	22-Aug-00	Release Lake Camp 3.1 km w. Winter rd.	58-4.35' N, 110-54.4' W	D.Macaulay
Geometridae	Hydriomena furcata	(Thunb.)	22-Aug-00	Richardson R. crossing, Ft. Chipewyan winter rd.	58-3.5' N, 110-55.8' W	D.Macaulay
Geometridae	Hydriomena ruberata	(Freyer)	13-Jun-00	Richardson R. crossing, Ft. Chipewyan winter rd.	58-3.5' N, 110-55.8' W	C. Schmidt
Geometridae	Lobophora nivigerata	Wlk.	14-Jun-00	Richardson River Dunes Wildland Park, ~15km E. Embarras airstrip	58-10.3' N, 111-11.0' W	C. Schmidt
Geometridae	Mesothea incertata	(Hulst)	12-Jun-00	Marguerite Crag & Tail Wildland Park	57-34.0' N, 110-47.0'W	C. Schmidt
Geometridae	Mesothea incertata	(Hulst)	14-Jun-00	Richardson River Dunes Wildland Park, ~15km E. Embarras airstrip	58-10.3' N, 111-11.0' W	C. Schmidt
Geometridae	Mesothea incertata	(Hulst)	15-Jun-00	Marguerite Crag & Tail Wildland Park	57-42.0' N, 110-20' W	C. Schmidt
Geometridae	Metarranthis duaria	(Gn.)	12-Jun-00	Marguerite Crag & Tail Wildland Park	57-34.0' N, 110-47.0'W	C. Schmidt

Family	Species	Auth.	Notes Date	Locality	Lat./Long.	Collector
Geometridae	Metarranthis duaria	(Gn.)	15-Jun-00	Gogo L., Richardson fire tower, Km 76 Ft. Chipewyan Rd.	57-53.0' N, 111-2.0' W	C. Schmidt
Geometridae	Nepytia canosaria	(Wlk.)	23-Aug-00	Athabasca Dunes, Maybelle River Park	58-9.0' N, 110-54.3' W	D. Lawrie
Geometridae	Prochoerodes transversata	(Drury)	23-Aug-00	Athabasca Dunes, Maybelle River Park	58-9.0' N, 110-54.3' W	D. Lawrie
Geometridae	Rheumaptera hastata	(L.)	12-Jun-00	Marguerite Crag & Tail Wildland Park	57-34.0' N, 110-47.0'W	C. Schmidt
Geometridae	Rheumaptera hastata	(L.)	13-Jun-00	Richardson R. crossing, Ft. Chipewyan winter rd.	58-3.5' N, 110-55.8' W	G. Pohl
Geometridae	Semiothisa neptaria	(Gn.)	16-Jun-00	Gogo L., Richardson fire tower, Km 76 Ft. Chipewyan Rd.	57-53.0' N, 111-2.0' W	C. Schmidt
Geometridae	Semiothisa unipunctaria	(W.S. Wright)	12-Jun-00	Marguerite Crag & Tail Wildland Park	57-34.0' N, 110-47.0'W	C. Schmidt
Geometridae	Semiothisa unipunctaria	(W.S. Wright)	15-Jun-00	Marguerite Crag & Tail Wildland Park	57-42.0' N, 110-20' W	C. Schmidt
Lasiocampidae	Malacosoma disstria	(Hbn.)	21-Aug-00	Richardson R. crossing, Ft. Chipewyan winter rd.	58-3.5' N, 110-55.8' W	D. Lawrie
Lasiocampidae	Phyllodesma americana	(Harris)	15-Jun-00	Gogo L., Richardson fire tower, Km 76 Ft. Chipewyan Rd.	57-53.0' N, 111-2.0' W	C. Schmidt
Noctuidae	Abagrotis brunneipennis	(Grt.)	21-Aug-00	Release Lake Camp 3.1 km w. Winter rd.	58-4.35' N, 110-54.4' W	D. Lawrie
Noctuidae	Abagrotis placida	(Grote)	23-Aug-00	Athabasca Dunes, Maybelle River Park	58-9.0' N, 110-54.3' W	D.Macaulay
Noctuidae	Acronicta grisea	Wlk.	15-Jun-00	Gogo L., Richardson fire tower, Km 76 Ft. Chipewyan Rd.	57-53.0' N, 111-2.0' W	C. Schmidt
Noctuidae	Acronicta oblinita	(J.E. Sm.)	15-Jun-00	Gogo L., Richardson fire tower, Km 76 Ft. Chipewyan Rd.	57-53.0' N, 111-2.0' W	C. Schmidt
Noctuidae	Agrotis obliqua	(Sm.)	15-Jun-00	Gogo L., Richardson fire tower, Km 76 Ft. Chipewyan Rd.	57-53.0' N, 111-2.0' W	C. Schmidt
Noctuidae	Agrotis vetusta	(Wlk.)	23-Aug-00	Athabasca Dunes, Maybelle River Park	58-9.0' N, 110-54.3' W	D. Lawrie
Noctuidae	Agrotis vetusta	(Wlk.)	23-Aug-00	Athabasca Dunes, Maybelle River Park	58-9.0' N, 110-54.3' W	D.Macaulay
Noctuidae	Aletia oxygala	(Grt.)	13-Jun-00	Richardson R. crossing, Ft. Chipewyan winter rd.	58-3.5' N, 110-55.8' W	C. Schmidt
Noctuidae	Amphipoea americana	(Speyer)	22-Aug-00	Richardson R. crossing, Ft. Chipewyan winter rd.	58-3.5' N, 110-55.8' W	D.Macaulay
Noctuidae	Anarta luteola	G. & R.	13-Jun-00	10km N. Richardson fire tower, km83 Ft. Chipewyan winter rd.	57-57.2' N, 111-4.0' W	C. Schmidt
Noctuidae	Anartomima secedens	(Wlk.)	14-Jun-00	Gogo L., Richardson fire tower, Km 76 Ft. Chipewyan Rd.	57-53.0' N, 111-2.0' W	C. Schmidt

Appendix 2. Lepidoptera species (macro-lepidoptera) collected in or near three wildland parks in the Canadian Shield of northeast Alberta during 2000.							
Family	Species	Auth.	Notes	Date	Locality	Lat./Long.	Collector
Noctuidae	Anathix puta	(G. & R.)		21-Aug-00	Release Lake Camp 3.1 km w. Winter rd.	58-4.35' N, 110-54.4' W	D.Macaulay
Noctuidae	Androloma maccullochii	(Kirby)		12-Jun-00	Embarras airstrip, Ft. Chipewyan winter Rd.	58-12.0' N, 111-23' W	G. Pohl
Noctuidae	Andropolia contacta	(Wlk.)		21-Aug-00	Richardson R. crossing, Ft. Chipewyan winter rd.	58-3.5' N, 110-55.8' W	D. Lawrie
Noctuidae	Andropolia contacta	(Wlk.)		22-Aug-00	Richardson R. crossing, Ft. Chipewyan winter rd.	58-3.5' N, 110-55.8' W	D.Macaulay
Noctuidae	Apamea devastator	(Brace)		23-Aug-00	Athabasca Dunes, Maybelle River Park	58-9.0' N, 110-54.3' W	D.Macaulay
Noctuidae	Apharetra dentata	(Grote)		21-Aug-00	Release Lake Camp 3.1 km w. Winter rd.	58-4.35' N, 110-54.4' W	D. Lawrie
Noctuidae	Apharetra dentata	(Grote)		21-Aug-00	Release Lake Camp 3.1 km w. Winter rd.	58-4.35' N, 110-54.4' W	D.Macaulay
Noctuidae	Apharetra dentata	(Grote)		21-Aug-00	Richardson R. crossing, Ft. Chipewyan winter rd.	58-3.5' N, 110-55.8' W	D. Lawrie
Noctuidae	Apharetra dentata	(Grote)		22-Aug-00	Richardson R. crossing, Ft. Chipewyan winter rd.	58-3.5' N, 110-55.8' W	D.Macaulay
Noctuidae	Archanara subflava	(Grote)		23-Aug-00	Athabasca Dunes, Maybelle River Park	58-9.0' N, 110-54.3' W	D. Lawrie
Noctuidae	Archanara subflava	(Grote)		23-Aug-00	Athabasca Dunes, Maybelle River Park	58-9.0' N, 110-54.3' W	D.Macaulay
Noctuidae	Brachylomia algens	(Grote)		22-Aug-00	Richardson R. crossing, Ft. Chipewyan winter rd.	58-3.5' N, 110-55.8' W	D.Macaulay
Noctuidae	Caradrina montana	(Bremer)		21-Aug-00	Release Lake Camp 3.1 km w. Winter rd.	58-4.35' N, 110-54.4' W	D.Macaulay
Noctuidae	Catocala briseis	Edwards		21-Aug-00	Richardson R. crossing, Ft. Chipewyan winter rd.	58-3.5' N, 110-55.8' W	D. Lawrie
Noctuidae	Catocala briseis	Edwards		22-Aug-00	Richardson R. crossing, Ft. Chipewyan winter rd.	58-3.5' N, 110-55.8' W	D.Macaulay
Noctuidae	Catocala briseis	Edwards		23-Aug-00	Athabasca Dunes, Maybelle River Park	58-9.0' N, 110-54.3' W	D.Macaulay
Noctuidae	Celaena reniformis	(Grote)		21-Aug-00	Release Lake Camp 3.1 km w. Winter rd.	58-4.35' N, 110-54.4' W	D. Lawrie
Noctuidae	Celaena reniformis	(Grote)		21-Aug-00	Release Lake Camp 3.1 km w. Winter rd.	58-4.35' N, 110-54.4' W	D.Macaulay
Noctuidae	Celaena reniformis	(Grote)		22-Aug-00	Richardson R. crossing, Ft. Chipewyan winter rd.	58-3.5' N, 110-55.8' W	D.Macaulay
Noctuidae	Celaena reniformis	(Grote)		23-Aug-00	Athabasca Dunes, Maybelle River Park	58-9.0' N, 110-54.3' W	D.Macaulay
Noctuidae	Chortodes defecta	(Grote)		22-Aug-00	Richardson R. crossing, Ft. Chipewyan winter rd.	58-3.5' N, 110-55.8' W	D.Macaulay

Appendix 2. Lep	ppendix 2. Lepidoptera species (macro-lepidoptera) collected in or near three wildland parks in the Canadian Shield of northeast Alberta during 2000.							
Family	Species	Auth.	Notes Date	Locality	Lat./Long.	Collector		
Noctuidae	Drasteria adumbrata	(Behr)	15-Jun-00	Gogo L., Richardson fire tower, Km 76 Ft. Chipewyan Rd.	57-53.0' N, 111-2.0' W	C. Schmidt		
Noctuidae	Drasteria hudsonica	(G.&R.)	13-Jun-00	Richardson R. crossing, Ft. Chipewyan winter rd.	58-3.5' N, 110-55.8' W	C. Schmidt		
Noctuidae	Eurois occulta	(L.)	22-Aug-00	Richardson R. crossing, Ft. Chipewyan winter rd.	58-3.5' N, 110-55.8' W	D.Macaulay		
Noctuidae	Euxoa cursoria	(Hufn.)	23-Aug-00	Athabasca Dunes, Maybelle River Park	58-9.0' N, 110-54.3' W	D. Lawrie		
Noctuidae	Euxoa detersa	(Wlk.)	21-Aug-00	Richardson R. crossing, Ft. Chipewyan winter rd.	58-3.5' N, 110-55.8' W	D. Lawrie		
Noctuidae	Euxoa detersa	(Wlk.)	23-Aug-00	Athabasca Dunes, Maybelle River Park	58-9.0' N, 110-54.3' W	D. Lawrie		
Noctuidae	Euxoa detersa	(Wlk.)	23-Aug-00	Athabasca Dunes, Maybelle River Park	58-9.0' N, 110-54.3' W	D.Macaulay		
Noctuidae	Euxoa perpolita	(Morr.)	21-Aug-00	Release Lake Camp 3.1 km w. Winter rd.	58-4.35' N, 110-54.4' W	D.Macaulay		
Noctuidae	Fishia enthea	Grote	22-Aug-00	Richardson R. crossing, Ft. Chipewyan winter rd.	58-3.5' N, 110-55.8' W	D.Macaulay		
Noctuidae	Hemipachnobia monochromatea	(Morrison)	13-Jun-00	Richardson R. crossing, Ft. Chipewyan winter rd.	58-3.5' N, 110-55.8' W	C. Schmidt		
Noctuidae	Hillia iris	(Zetterstedt)	21-Aug-00	Release Lake Camp 3.1 km w. Winter rd.	58-4.35' N, 110-54.4' W	D. Lawrie		
Noctuidae	Hillia iris	(Zetterstedt)	22-Aug-00	Richardson R. crossing, Ft. Chipewyan winter rd.	58-3.5' N, 110-55.8' W	D.Macaulay		
Noctuidae	Hillia iris	(Zetterstedt)	23-Aug-00	Athabasca Dunes, Maybelle River Park	58-9.0' N, 110-54.3' W	D.Macaulay		
Noctuidae	Hypena humuli	Harris	22-Aug-00	Richardson R. crossing, Ft. Chipewyan winter rd.	58-3.5' N, 110-55.8' W	D.Macaulay		
Noctuidae	Hypena humuli	Harris	23-Aug-00	Athabasca Dunes, Maybelle River Park	58-9.0' N, 110-54.3' W	D.Macaulay		
Noctuidae	Idia aemula	Hübner	21-Aug-00	Release Lake Camp 3.1 km w. Winter rd.	58-4.35' N, 110-54.4' W	D.Macaulay		
Noctuidae	Idia aemula	Hübner	22-Aug-00	Richardson R. crossing, Ft. Chipewyan winter rd.	58-3.5' N, 110-55.8' W	D.Macaulay		
Noctuidae	lpimorpha pleonectusa	Grote	23-Aug-00	Athabasca Dunes, Maybelle River Park	58-9.0' N, 110-54.3' W	D.Macaulay		
Noctuidae	Lacanobia radix	(Wlk.)	15-Jun-00	Gogo L., Richardson fire tower, Km 76 Ft. Chipewyan Rd.	57-53.0' N, 111-2.0' W	C. Schmidt		
Noctuidae	Lacanobia radix	(Wlk.)	23-Aug-00	Athabasca Dunes, Maybelle River Park	58-9.0' N, 110-54.3' W	D.Macaulay		
Noctuidae	Lacinipolia anguina	(Grote)	13-Jun-00	10km N. Richardson fire tower, km83 Ft. Chipewyan winter rd.	57-57.2' N, 111-4.0' W	C. Schmidt		

Appendix 2. Lepi	Appendix 2. Lepidoptera species (macro-lepidoptera) collected in or near three wildland parks in the Canadian Shield of northeast Alberta during 2000.							
Family	Species	Auth.	Notes	Date	Locality	Lat./Long.	Collector	
Noctuidae	Leucania insueta	Gunee		14-Jun-00	Gogo L., Richardson fire tower, Km 76 Ft. Chipewyan Rd.	57-53.0' N, 111-2.0' W	C. Schmidt	
Noctuidae	Lithacodia albidula	(Gn.)		13-Jun-00	Richardson R. crossing, Ft. Chipewyan winter rd.	58-3.5' N, 110-55.8' W	C. Schmidt	
Noctuidae	Lithacodia albidula	(Gn.)		14-Jun-00	Richardson River Dunes Wildland Park, ~15km E. Embarras airstrip	58-10.3' N, 111-11.0' W	C. Schmidt	
Noctuidae	Litholomia napaea	(Morrison)		21-Aug-00	Release Lake Camp 3.1 km w. Winter rd.	58-4.35' N, 110-54.4' W	D. Lawrie	
Noctuidae	Lithomoia germana	(Morr.)		22-Aug-00	Richardson R. crossing, Ft. Chipewyan winter rd.	58-3.5' N, 110-55.8' W	D.Macaulay	
Noctuidae	Oligia egens	(Wlk.)		23-Aug-00	Athabasca Dunes, Maybelle River Park	58-9.0' N, 110-54.3' W	D.Macaulay	
Noctuidae	Oligia illocata	(Wlk.)		22-Aug-00	Release Lake Camp 3.1 km w. Winter rd.	58-4.35' N, 110-54.4' W	D.Macaulay	
Noctuidae	Oligia illocata	(Wlk.)		22-Aug-00	Richardson R. crossing, Ft. Chipewyan winter rd.	58-3.5' N, 110-55.8' W	D.Macaulay	
Noctuidae	Oligia illocata	(Wlk.)		23-Aug-00	Athabasca Dunes, Maybelle River Park	58-9.0' N, 110-54.3' W	D.Macaulay	
Noctuidae	Oligia mactata	(Gn.)		22-Aug-00	Richardson R. crossing, Ft. Chipewyan winter rd.	58-3.5' N, 110-55.8' W	D.Macaulay	
Noctuidae	Paradiarsia littoralis	(Pack.)		14-Jun-00	Gogo L., Richardson fire tower, Km 76 Ft. Chipewyan Rd.	57-53.0' N, 111-2.0' W	C. Schmidt	
Noctuidae	Parastichtis suspecta	(Hbn.)		22-Aug-00	Richardson R. crossing, Ft. Chipewyan winter rd.	58-3.5' N, 110-55.8' W	D.Macaulay	
Noctuidae	Protolampra rufipectus	(Morrison)		22-Aug-00	Richardson R. crossing, Ft. Chipewyan winter rd.	58-3.5' N, 110-55.8' W	D.Macaulay	
Noctuidae	Protorthodes oviduca	(Gn.)		13-Jun-00	Richardson R. crossing, Ft. Chipewyan winter rd.	58-3.5' N, 110-55.8' W	C. Schmidt	
Noctuidae	Protorthodes oviduca	(Gn.)		15-Jun-00	Gogo L., Richardson fire tower, Km 76 Ft. Chipewyan Rd.	57-53.0' N, 111-2.0' W	C. Schmidt	
Noctuidae	Sunira verberata	Smith)		23-Aug-00	Athabasca Dunes, Maybelle River Park	58-9.0' N, 110-54.3' W	D.Macaulay	
Noctuidae	Syngrapha epigaea	(Grote)		22-Aug-00	Release Lake Camp 3.1 km w. Winter rd.	58-4.35' N, 110-54.4' W	D.Macaulay	
Noctuidae	Syngrapha octoscripta	(Grote)		21-Aug-00	Release Lake Camp 3.1 km w. Winter rd.	58-4.35' N, 110-54.4' W	D. Lawrie	
Noctuidae	Syngrapha viridisigma	(Grote)		21-Aug-00	Release Lake Camp 3.1 km w. Winter rd.	58-4.35' N, 110-54.4' W	D.Macaulay	
Noctuidae	Syngrapha viridisigma	(Grote)		22-Aug-00	Richardson R. crossing, Ft. Chipewyan winter rd.	58-3.5' N, 110-55.8' W	D.Macaulay	
Noctuidae	Xanthia nr. togata	(Esper)		22-Aug-00	Richardson R. crossing, Ft. Chipewyan winter rd.	58-3.5' N, 110-55.8' W	D.Macaulay	

Family	Species	Auth.	Notes	Date	Locality	Lat./Long.	Collector
Noctuidae	Xanthia nr. togata	(Esper)		23-Aug-00	Athabasca Dunes, Maybelle River Park	58-9.0' N, 110-54.3' W	D.Macaulay
Noctuidae	Xestia imperita	(Hübner)		22-Aug-00	Richardson R. crossing, Ft. Chipewyan winter rd.	58-3.5' N, 110-55.8' W	D.Macaulay
Noctuidae	Xestia praevia	Laf.		21-Aug-00	Richardson R. crossing, Ft. Chipewyan winter rd.	58-3.5' N, 110-55.8' W	D. Lawrie
Noctuidae	Xestia smithii	(Snellen)		23-Aug-00	Athabasca Dunes, Maybelle River Park	58-9.0' N, 110-54.3' W	D.Macaulay
Noctuidae	Xylotype capax	(Grote)		21-Aug-00	Richardson R. crossing, Ft. Chipewyan winter rd.	58-3.5' N, 110-55.8' W	D. Lawrie
Noctuidae	Zale duplicata	(Bethune)		13-Jun-00	Richardson R. crossing, Ft. Chipewyan winter rd.	58-3.5' N, 110-55.8' W	C. Schmidt
Notodontidae	Furcula occidentalis	(Lintner)		13-Jun-00	Richardson R. crossing, Ft. Chipewyan winter rd.	58-3.5' N, 110-55.8' W	C. Schmidt
Sphingidae	Hemaris thysbe	(F.)		14-Jun-00	Richardson River Dunes Wildland Park, ~15km E. Embarras airstrip	58-10.3' N, 111-11.0' W	C. Schmidt
Sphingidae	Lapara bombycoides	Wlk.		13-Jun-00	10km N. Richardson fire tower, km83 Ft. Chipewyan winter rd.	57-57.2' N, 111-4.0' W	C. Schmidt
Sphingidae	Lapara bombycoides	Wlk.		15-Jun-00	Marguerite Crag & Tail Wildland Park	57-42.0' N, 110-20' W	C. Schmidt
Sphingidae	Smerinthus jamaicensis	(Drury)		15-Jun-00	Gogo L., Richardson fire tower, Km 76 Ft. Chipewyan Rd.	57-53.0' N, 111-2.0' W	C. Schmidt
Sphingidae	Sphinx poecila	Steph.		15-Jun-00	Gogo L., Richardson fire tower, Km 76 Ft. Chipewyan Rd.	57-53.0' N, 111-2.0' W	C. Schmidt